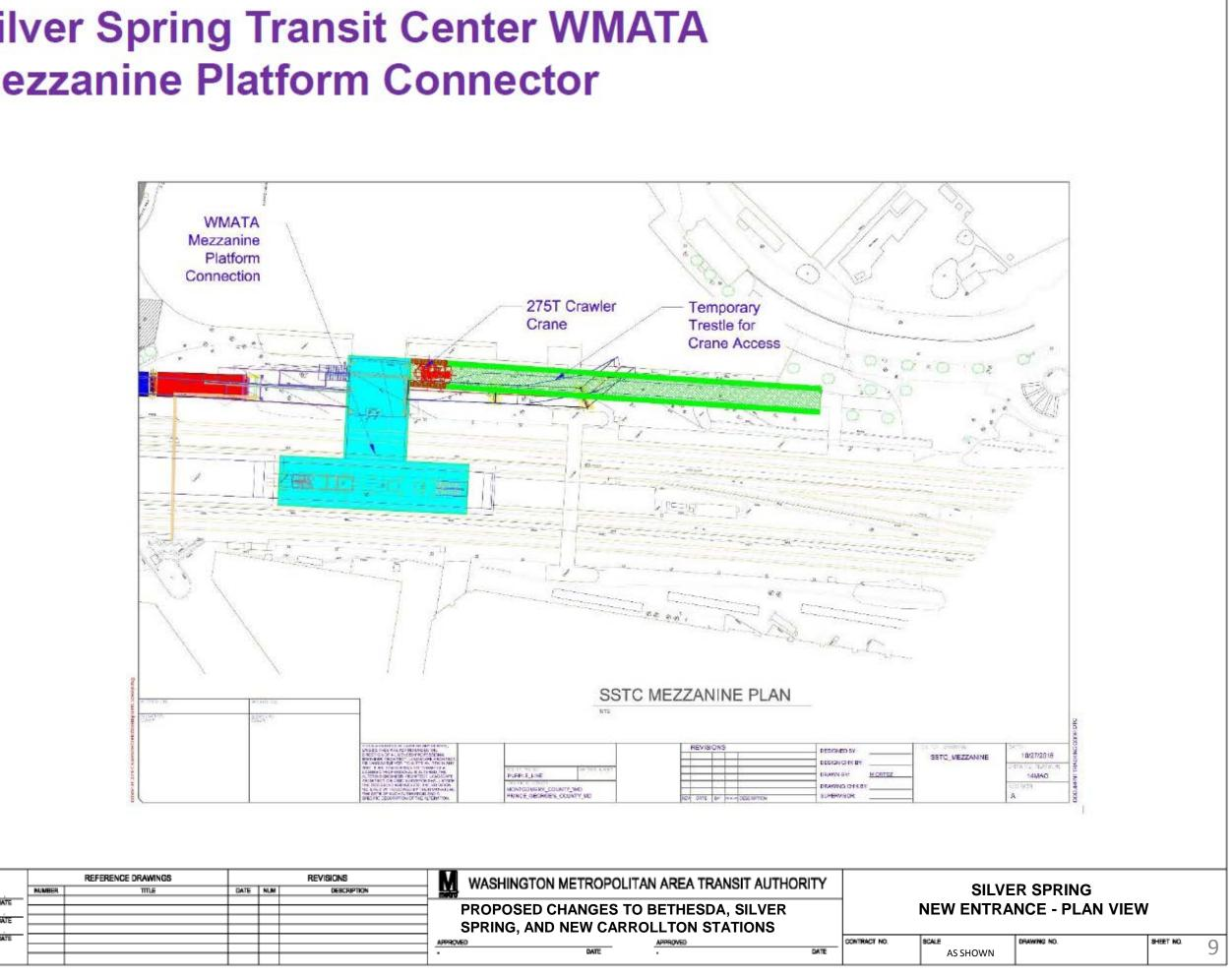
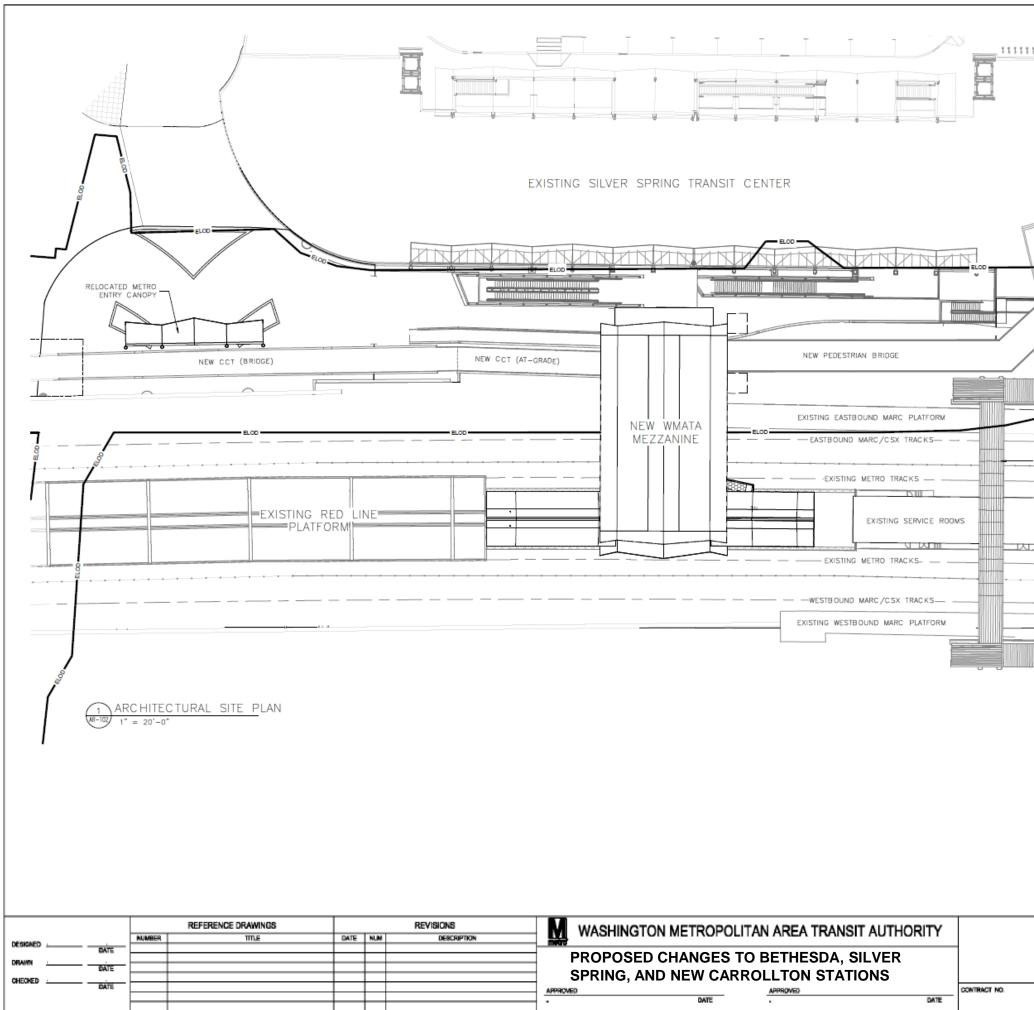


Silver Spring Transit Center WMATA Mezzanine Platform Connector

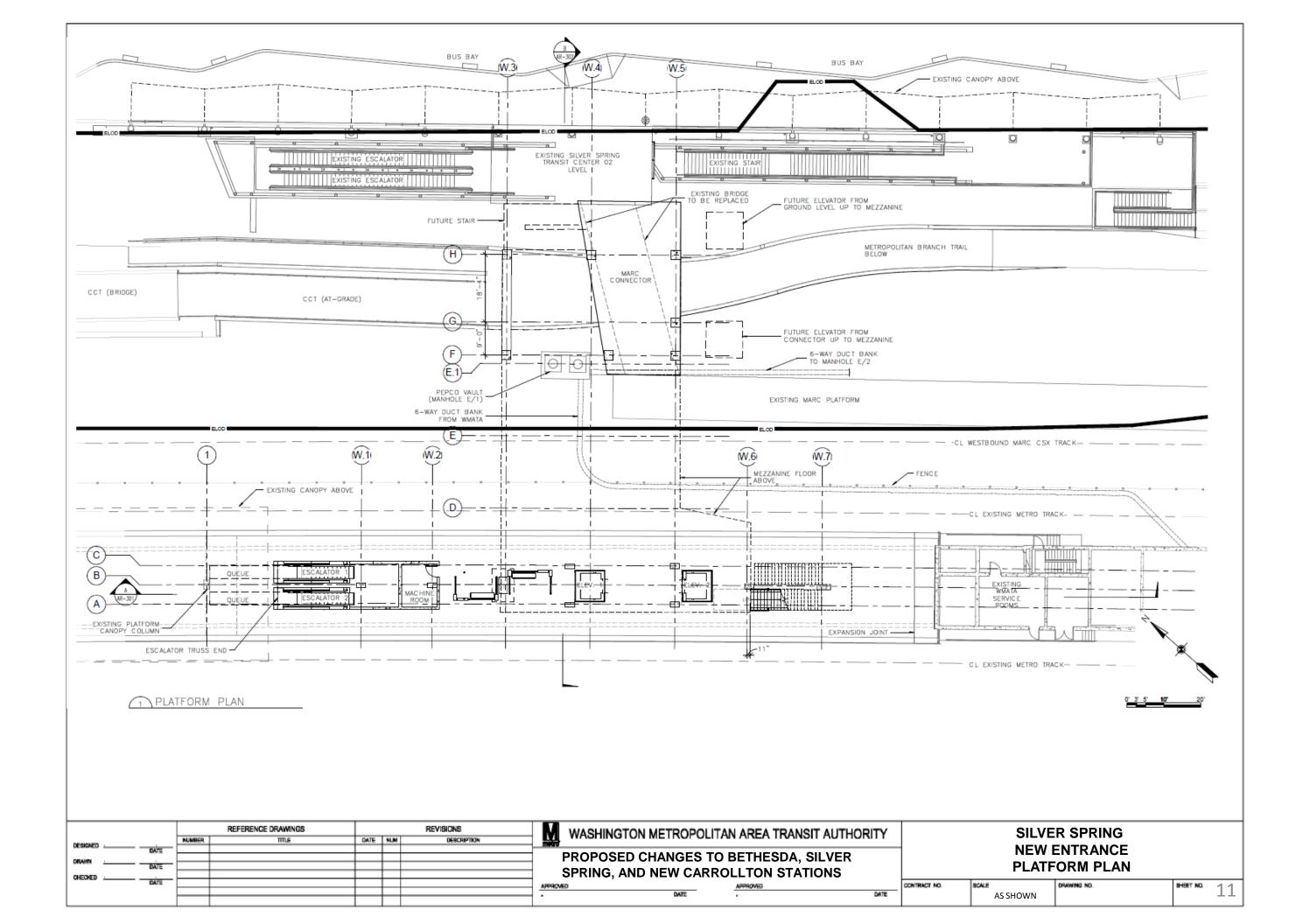


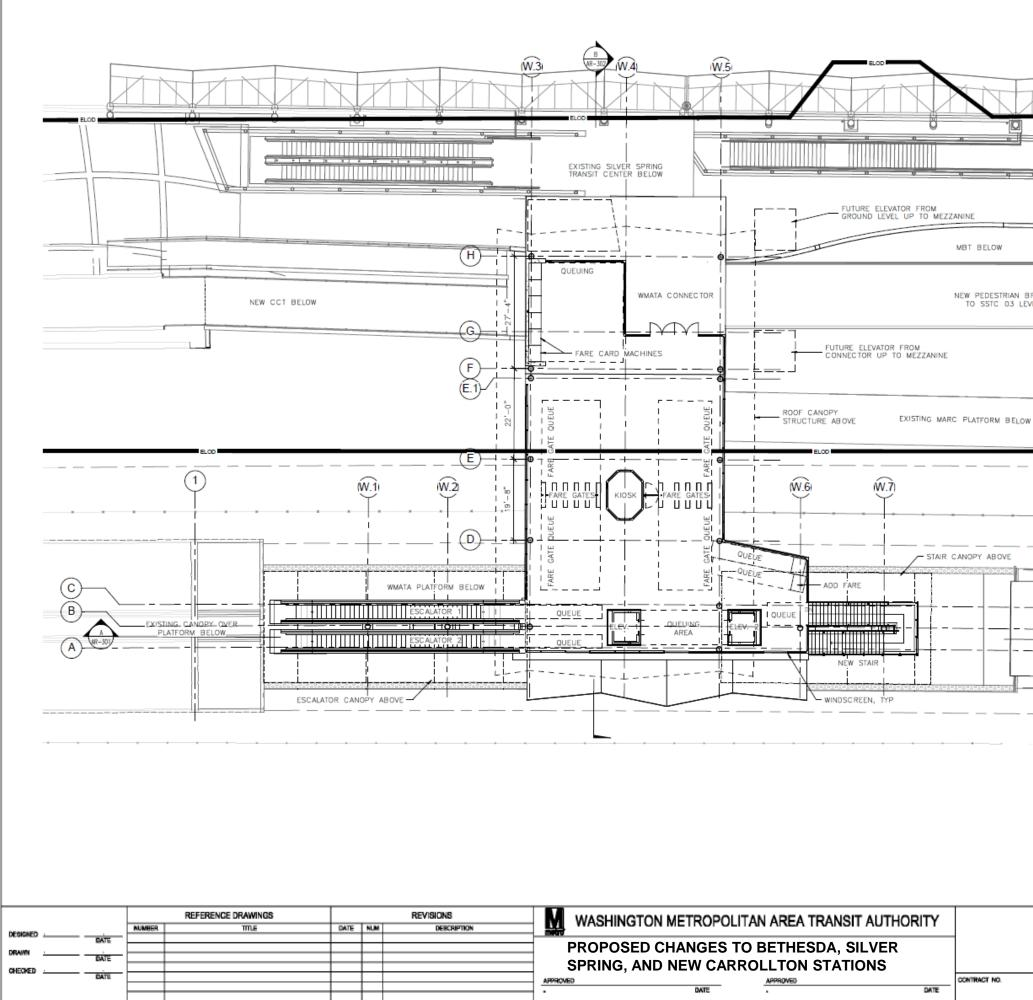
			REFERENCE DRAWINGS			REVISIONS		WASHINGTON METROPOLITAN AREA TRANSIT AUTHORITY	
DESIG	NED .	NUMBER	me	DATE	NUM	DESCRIPTION			
Land	DATE								1
DRAW	N							PROPOSED CHANGES TO BETHESDA, SILVER	
	DATE			L				SPRING, AND NEW CARROLLTON STATIONS	
CHECK				<u> </u>	-			SPRING, AND NEW CARROLLION STATIONS	
	DATE				L		AP	APROVED APPROVED	CONTRACT NO.
					-			DATE - DATE	



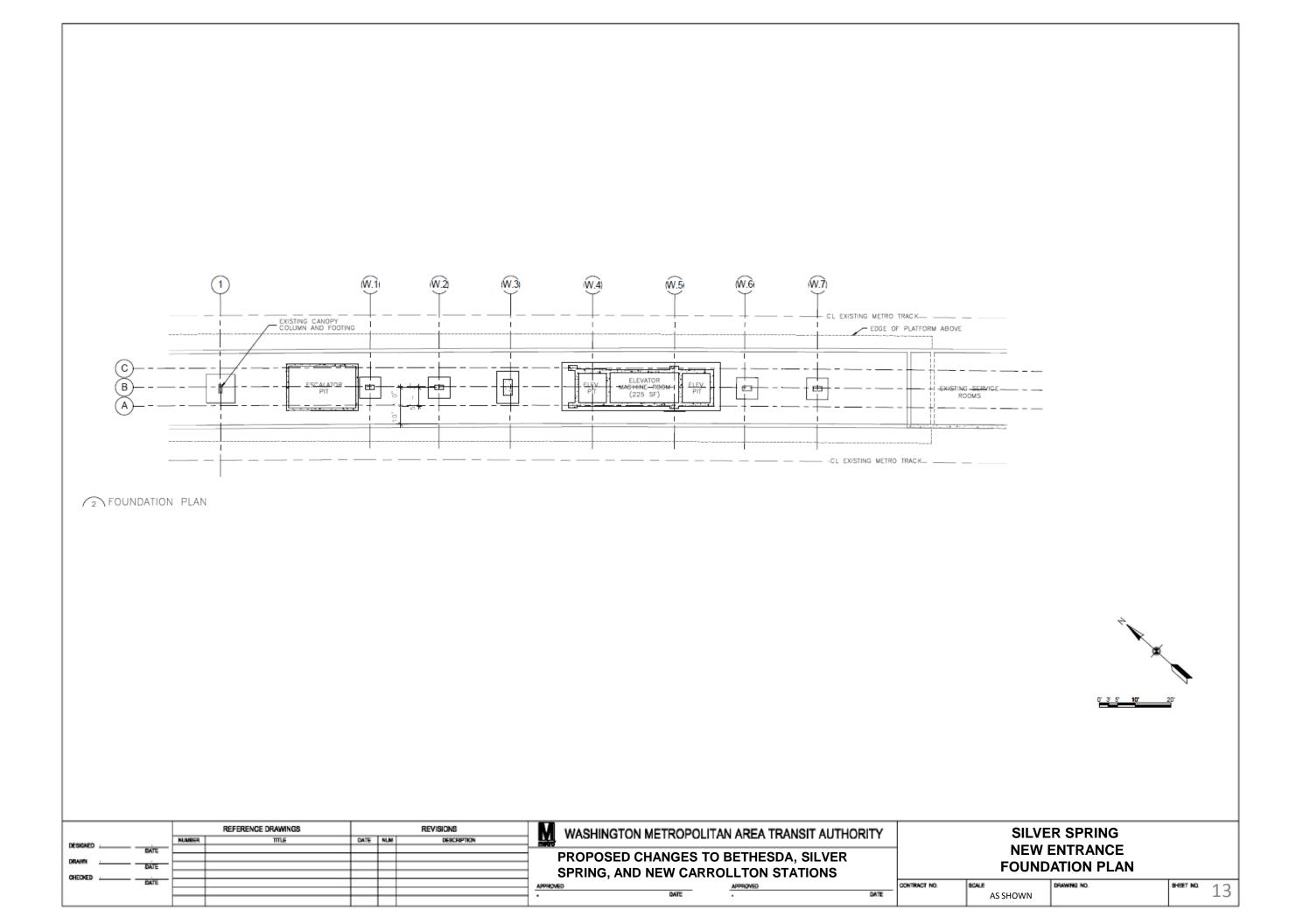
ELOD	
EXISTING MARC BRIDGE	
	· · ·

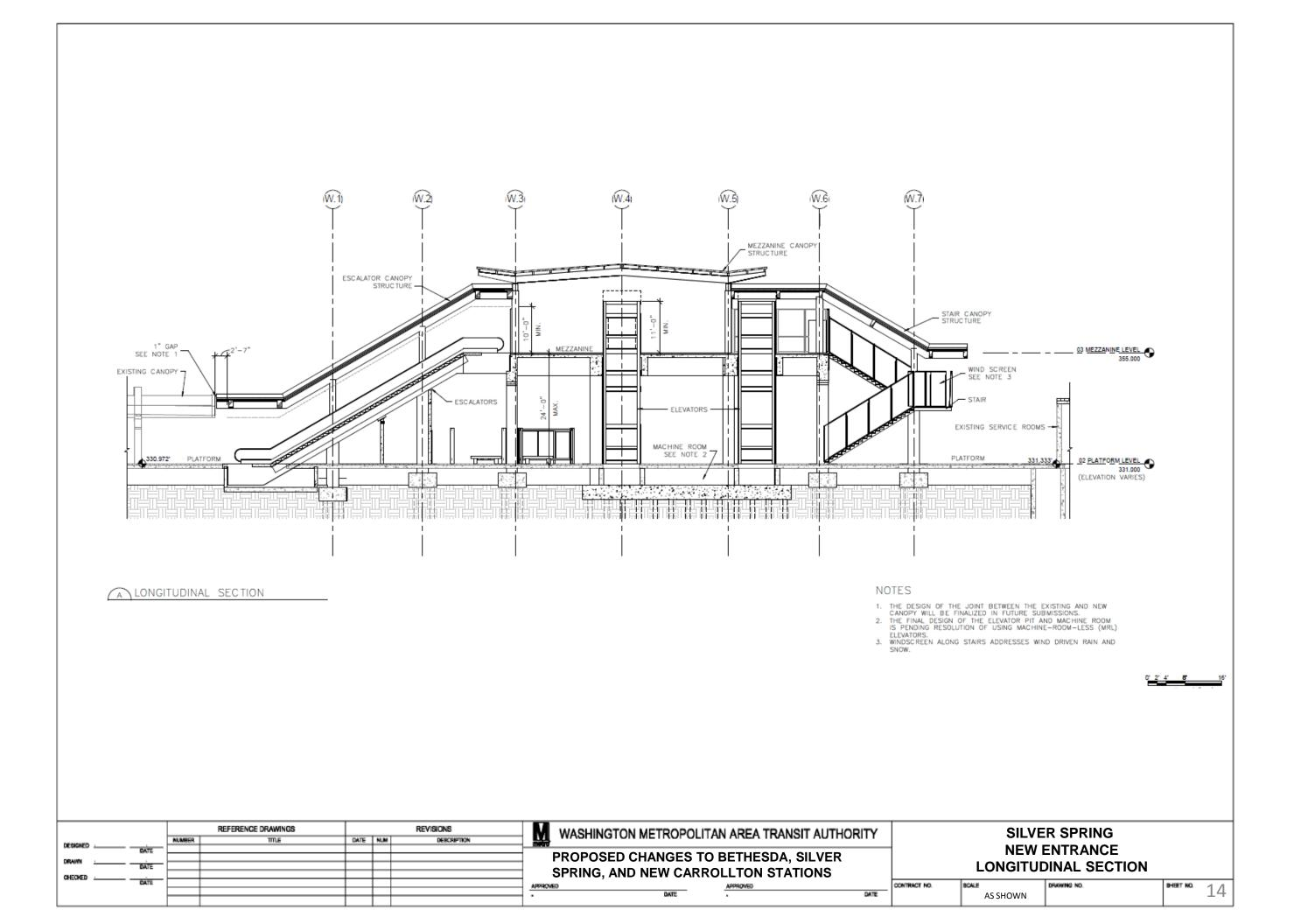
B	
	• •
0'5'10' 20'	۲ ⁻ 40'
SILVER SPRING	
NEW ENTRANCE	
ARCHITECTURAL SITE PLAN	
	SHEET NO. 10
AS SHOWN	T0

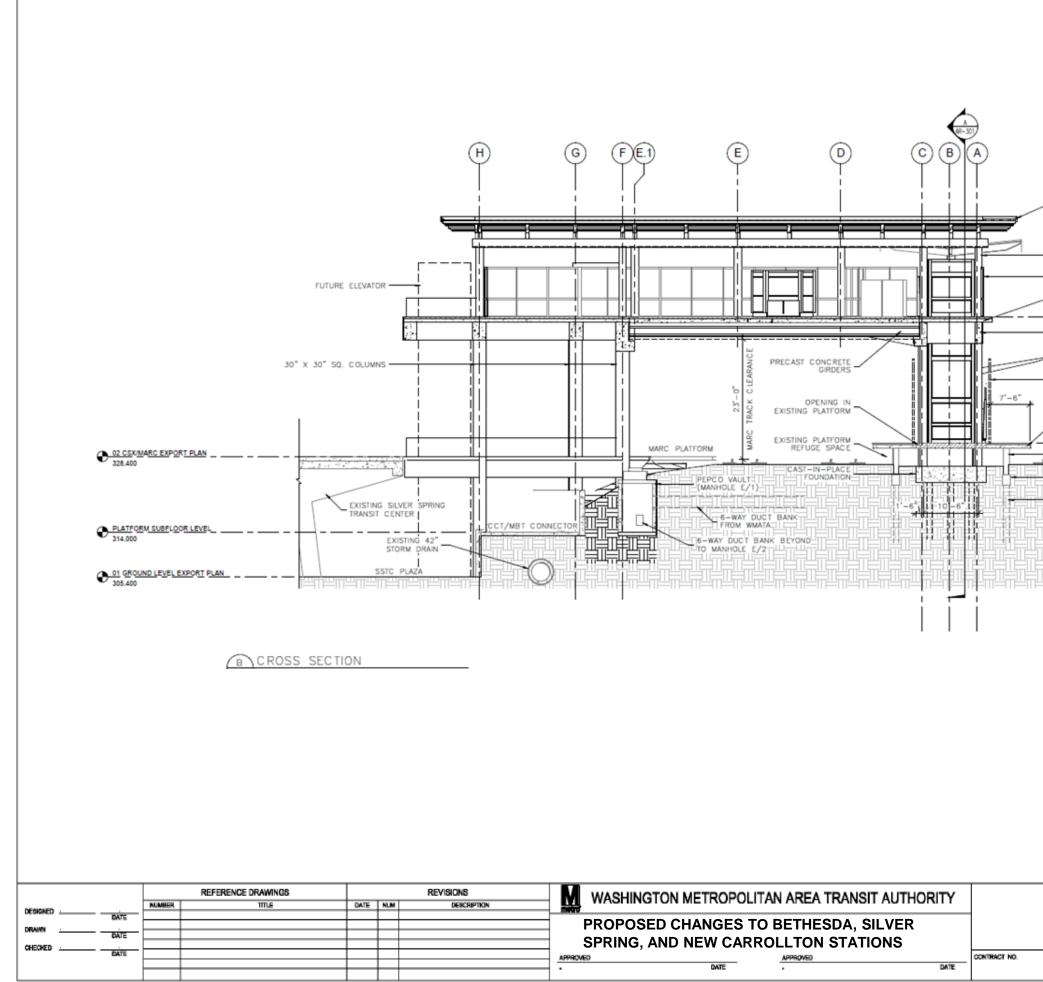




d d	<u></u>
= <u> </u>	
	/
BRIDGE	`
VEL	
	0 6
	11111111
	-
N	1001101
	4
	-
EXISTING WMATA SERVICE ROOM BELOW	
SILVER SPRING	
SILVER SPRING NEW ENTRANCE MEZZANINE LEVEL PLAN	20'







	ER SE ENTE SS SE	RAN ECTI	CE		4 5 	15
L COLUSTANDA STANDA NICRETE		PRIN	IG	0 <u>2</u>	4 8	16'
L COLURE				0 <u>2</u>	<u>;</u>	16'
L COLURE				<u>۳ ۲</u>	<u>- 5</u>	16'
L COLURE				0_2	4 <u>8</u>	16'
L COLURE				۳ <u>۲</u>	4 8	16'
L COLURE						
L COLURE						
L COLURE						
L COLURE						
L						
L	1 i i i					
LICTURE EL COLL STANDA DNC RETE LIEAM						
EL COLL STANDA DNC RETE	 तौ≡	<u>02</u> P <u>L</u>	A <u>TFORM</u> L <u>E</u> 331	000 (
EL COLL STANDA DNC RETE	DECK	00.01	TEADULE			
EL COLL STANDA	RUCTION DRK ZONE	-				
EL COLL						
UCTURE	Е	03 ME2	ZANINE LE			
UCTURE						
EL UC TURE	INALS					
	E					
	L UCTUR	L JCTURE	L JC TURE	IL JCTURE	ïl JC TURE	ĴL JCTURE