DISTRICT OF COLUMBIA

PROPOSED BUS SERVICE CHANGES

FISCAL YEAR 2011

WISCONSIN AVENUE LINE, ROUTE 31

SERVICE AREA

Friendship Heights, Tenleytown, Georgetown, Foggy Bottom, Potomac Park, State Department

HEADWAY CHANGE / TRIP ELIMINATION

Discontinue weekday trips leaving Friendship Heights at 5:25, 5:55, 6:20, and 6:35 a.m. and leaving Potomac Park at 5:59, 6:29, 6:41, 6:54, 7:09, and 7:20 a.m. Discontinue Saturday trips leaving Friendship Heights at 5:51 and 6:21 a.m. and leaving Potomac Park at 6:39 and 7:09 a.m.

ALTERNATIVE SERVICE AVAILABLE

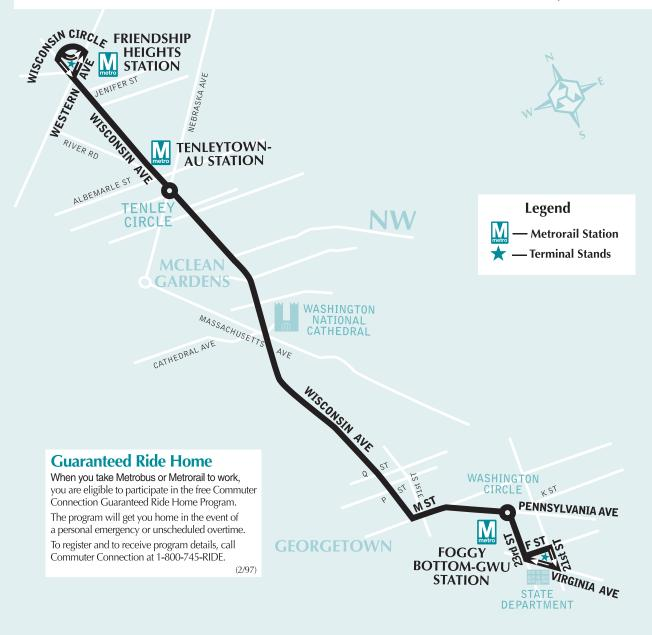
Routes 32 and 36 between Friendship Heights and Washington Circle. Route L1 between Washington Circle and Potomac Park.

Wisconsin Avenue Line Route 31

For route and schedule information

Call 202-637-7000

www.metroopensdoors.com



WMATA ©2008 For information regarding this map contact <R \bullet A \bullet D \bullet S>.

POTOMAC PARK

MOUNT PLEASANT LINE, ROUTE 42 ONLY

SERVICE AREA

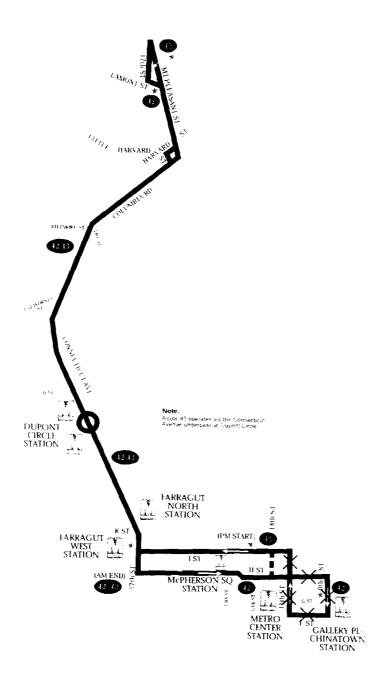
Mount Pleasant, Adams Morgan, Dupont Circle, Farragut Square, McPherson Square, Metro Center

ROUTE / SEGMENT ELIMINATION

Shorten Route 42 to operate between Mount Pleasant and Franklin Square via the current route from Mount Pleasant to the intersection of H Street & New York Avenue NW, then via New York Avenue, 13th Street, and I (Eye) Street to the new terminal on the north side of I (Eye) Street between 13th and 14th Streets. The portion of Route 42 between Franklin Square and 9th & G Streets NW would be discontinued. There would be no change in the frequency or span of service.

ALTERNATIVE SERVICE AVAILABLE

Route 42 passengers who use stops east of 13th Street could transfer to Routes 54, 80, G8, and X2.



When the take Methods of Methods to work visit an elicitie to participate in the first Communication on Courant work the Program. The program will get you believe the time the open of a participate of the program and to the test program deaths, calculated on the program of th



14TH STREET LINE, ROUTES 52, 53, 54

SERVICE AREA

Takoma, Walter Reed Army Medical Center, Brightwood, Brightwood Park, Columbia Heights, Reeves Center, Logan Circle, McPherson Square, Metro Center, Archives, L'Enfant Plaza

HEADWAY CHANGE / TRIP ELIMINATION

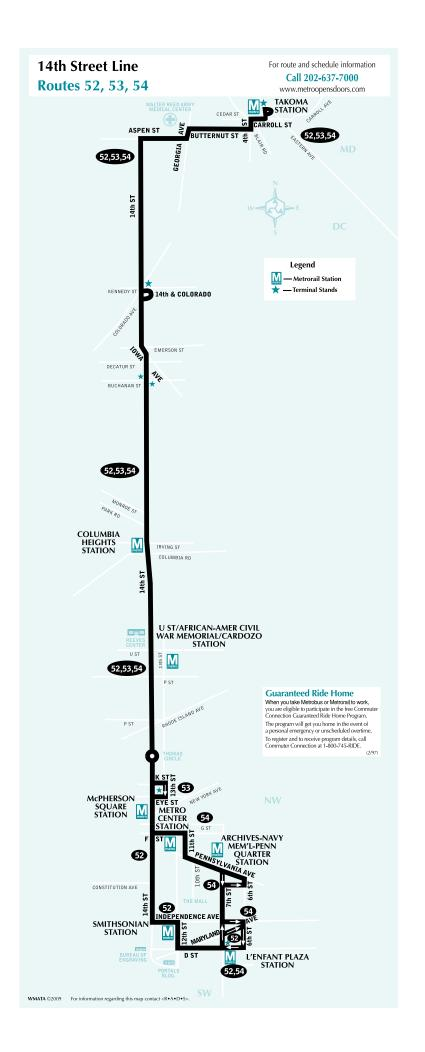
Reduce the frequency of a.m. and p.m. peak period service from 4 minutes to 5 minutes.

ROUTE / SEGMENT ELIMINATION

On weekdays between 9 a.m. and 3 p.m. and on Saturdays between 2 p.m. and 6 p.m., change the alternating pattern of Route 52 and 54 trips to an alternating pattern of Route 52, 53, and 54 trips. Between McPherson Square and L'Enfant Plaza, the frequency of service on Routes 52 and 54 would be changed from 15 minutes on each route to 20-24 minutes on each route.

ALTERNATIVE SERVICE AVAILABLE

All stops would continue to be served, but passengers using stops between McPherson Square and L'Enfant Plaza would have a longer wait for a bus.



FORT TOTTEN - PETWORTH LINE, ROUTES 60, 64

SERVICE AREA

Fort Totten Station, Armed Forces Retirement Home, Petworth, Park View, 11th Street NW, Shaw, Metro Center, Federal Triangle

HEADWAY CHANGE / TRIP ELIMINATION

Reduce the frequency of Route 64 service on weekdays between 9 a.m. and 3 p.m. from 20 minutes to 24 minutes. Reduce the frequency of Saturday service from 22 minutes to 30 minutes.

ROUTE / SEGMENT ELIMINATION

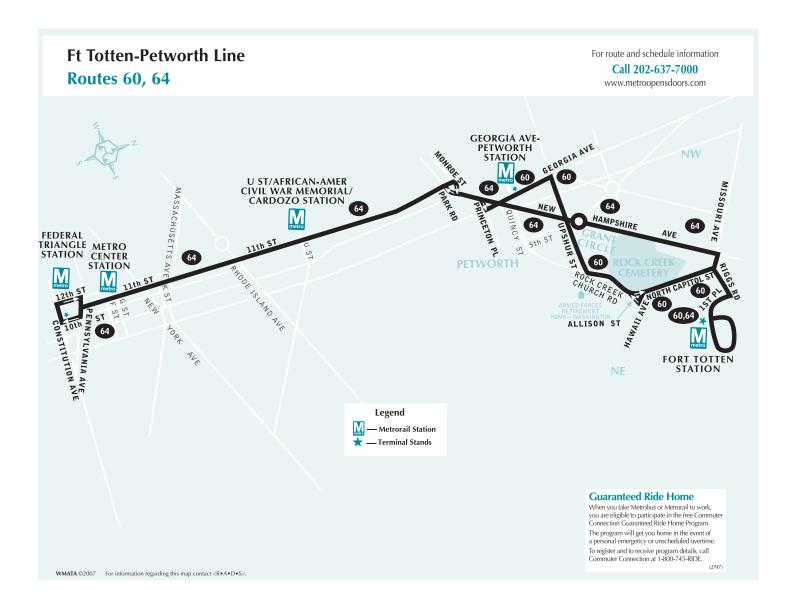
Discontinue all Route 60 service.

WEEKEND LATE NIGHT SERVICE

Discontinue late Friday night trips leaving Fort Totten at 12:43, 1:18, 1:54, and 2:29 a.m. and leaving Federal Triangle at 1:20, 1:55, 2:30, and 3:15 a.m. Discontinue late Saturday night trips leaving Fort Totten at 12:39, 1:19, 1:59, and 2:39 a.m. and leaving Federal Triangle at 1:15, 1:55, 2:35, and 3:15 a.m.

ALTERNATIVE SERVICE AVAILABLE

Most Route 60 passengers would have service on Routes 64 and H8. No service would be available on North Capitol Street between Riggs Road and Hawaii Avenue. No alternative service is available for late night trips proposed to be discontinued.



TAKOMA - PETWORTH LINE, ROUTE 62 ONLY

SERVICE AREA

Takoma, Manor Park, Petworth, Park View, Logan Circle, Metro Center, Federal Triangle

HEADWAY CHANGE / TRIP ELIMINATION

Between 9 a.m. and 3 p.m. on weekdays, reduce the frequency of Route 62 service from 15 minutes to 22 minutes.

WEEKEND LATE NIGHT SERVICE

Discontinue late Friday night trips leaving Takoma at 1:10, 1:45, 2:20, 2:53, and 3:26 a.m. and leaving Georgia Ave-Petworth Station at 1:27, 2:02, 2:37, 3:10, and 3:43 a.m. Discontinue late Saturday night trips leaving Takoma at 1:12, 1:52, 2:32, and 3:17 a.m. and leaving Georgia Ave-Petworth Station at 1:28, 2:08, 2:48, and 3:33 a.m.

ALTERNATIVE SERVICE AVAILABLE



GEORGIA AVENUE - 7TH STREET LINE, ROUTES 70, 71

SERVICE AREA

Silver Spring Station, Walter Reed Army Medical Center, Brightwood, Park View, Howard University, Washington Convention Center, Archives, L'Enfant Plaza, Fort McNair, Buzzard Point

HEADWAY CHANGE / TRIP ELIMINATION

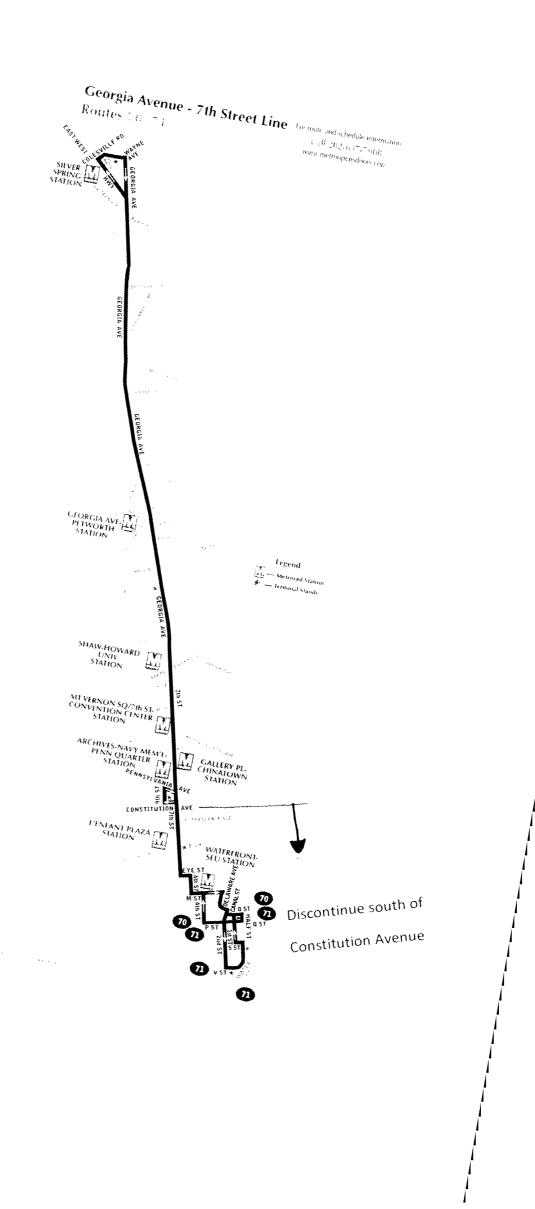
Reduce the frequency of a.m. and p.m. peak period service from 10 minutes to 12 minutes.

ELIMINATE OVERLAP WITH LOCAL SERVICE

Shorten Routes 70 and 71 to operate all trips between Silver Spring and Archives via the current route. The portion of these routes between Archives and Half & O Streets SW or Buzzard Point would be discontinued. (See alternative service available described below.)

ALTERNATIVE SERVICE AVAILABLE

If Routes 70 and 71 are discontinued south of Archives, it is proposed to reroute P6 from M Street SW via Delaware Avenue, Canal Street, P Street, and 4th Street back to M Street to replace Route 70 and via Delaware Avenue, Canal Street, 2nd Street, V Street, Half Street, S Street, 1st Street, P Street, and 4th Street back to M Street to replace Route 71. DC Circulator service operates on 7th Street between Archives and the Southwest waterfront.



NORTH CAPITOL STREET LINE, ROUTE 80

SERVICE AREA

Fort Totten Station, Providence Hospital, Brookland, Catholic University, Gallery Place-Chinatown Station, McPherson Square, Farragut Square, State Department, Kennedy Center

HEADWAY CHANGE / TRIP ELIMINATION

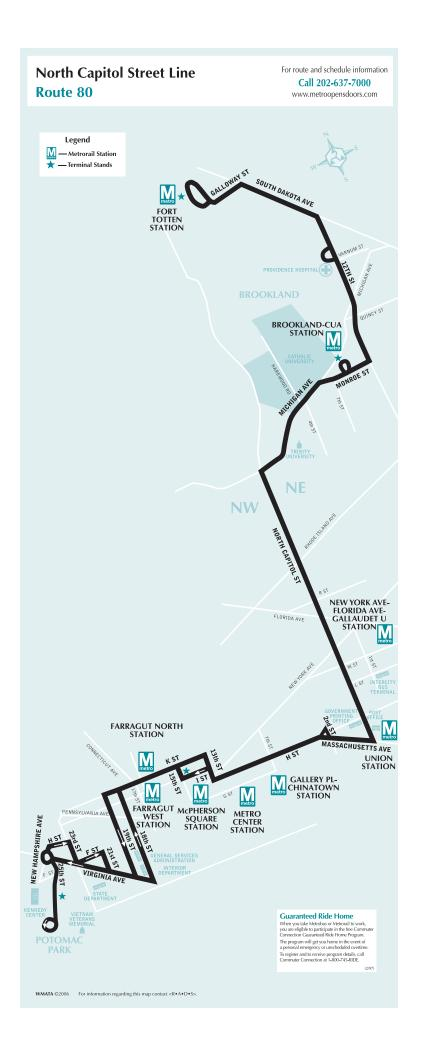
Reduce the frequency of a.m. peak period service from 8 minutes to 10 minutes.

ROUTE / SEGMENT ELIMINATION

On weekdays between 8 a.m. and 7 p.m., shorten every other trip to operate between Fort Totten Station and McPherson Square. Between McPherson Square and Kennedy Center, the frequency of service would be changed from 10-15 minutes to 20-30 minutes.

ALTERNATIVE SERVICE AVAILABLE

All stops would continue to be served, but passengers using stops between McPherson Square and Kennedy Center would have a longer wait for a bus.



STANTON ROAD LINE, ROUTE 94

SERVICE AREA

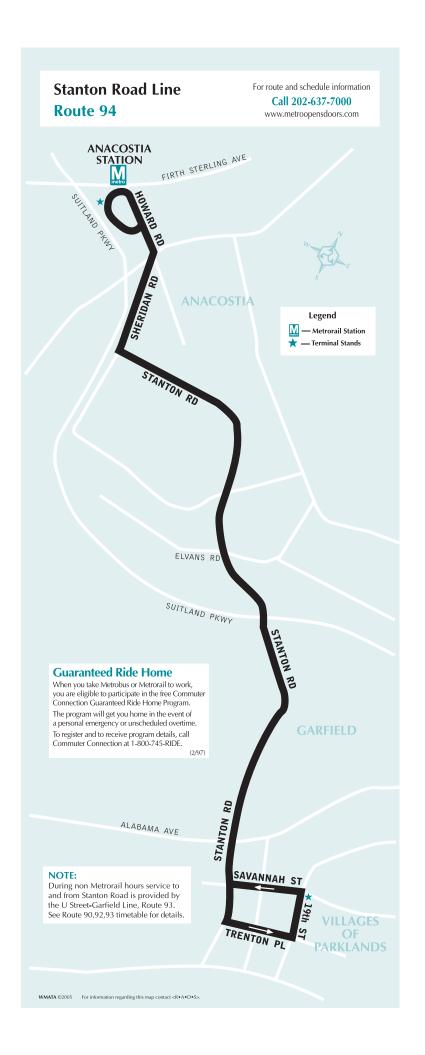
Villages of Parklands, Garfield, Anacostia Station

HEADWAY CHANGE / TRIP ELIMINATION

Reduce the frequency of a.m. peak period service from 12 to 18 minutes and p.m. peak period service from 11 minutes to 16 minutes.

ALTERNATIVE SERVICE AVAILABLE

All stops would continue to be served, but passengers would have a longer wait for a bus.



EAST CAPITOL STREET - CARDOZO LINE, ROUTE 96 ONLY

SERVICE AREA

Capitol Heights Station, Benning Road Station, Stadium-Armory Station, D.C. General Hospital, Capitol Hill, Union Station, Mount Vernon Triangle, Reeves Center, Adams Morgan, Woodley Park, McLean Gardens

WEEKEND LATE NIGHT SERVICE

Discontinue late Friday night trips leaving Capitol Heights at 1:14, 1:48, and 2:28 a.m. and leaving Duke Ellington Bridge at 1:33, 2:08, and 2:40 a.m. Discontinue late Saturday night trips leaving Capitol Heights at 1:19, 1:50, and 2:30 a.m. and leaving Duke Ellington Bridge at 1:30, 2:15, and 2:55 a.m.

ALTERNATIVE SERVICE AVAILABLE



ANACOSTIA - FORT DRUM LINE, ROUTE A4 ONLY

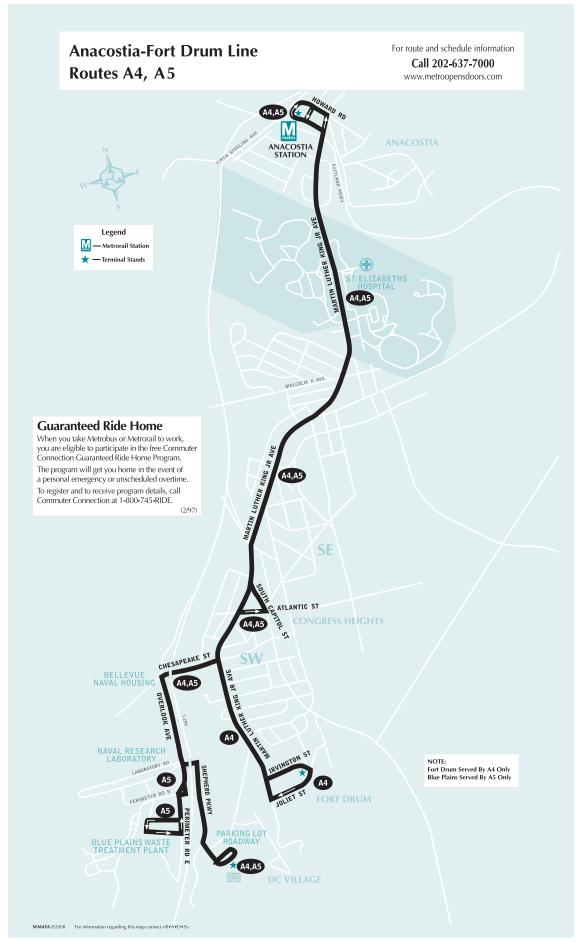
SERVICE AREA

D.C. Village, Naval Research Lab, Bellevue Naval Housing, Fort Drum, Congress Heights, St. Elizabeth's Hospital, Anacostia Station

WEEKEND LATE NIGHT SERVICE

Discontinue late Friday night trips leaving D.C. Village at 12:29 a.m. and leaving Anacostia Station at 1:00, 1:30, 2:00, 2:30, 3:00, and 3:30 a.m. Discontinue late Saturday night trips leaving D.C. Village at 12:30 a.m. and leaving Anacostia Station at 1:00, 1:30, 2:00, 2:30, and 3:00 a.m.

ALTERNATIVE SERVICE AVAILABLE



SOUTH CAPITOL STREET LINE, ROUTE A9

SERVICE AREA

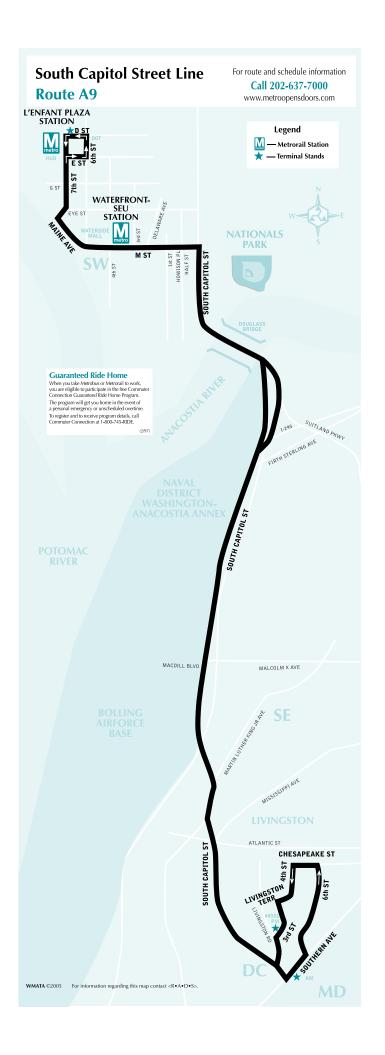
Livingston, Bolling Air Force Base, Naval District Washington - Anacostia Annex, Waterfront-SEU Station, L'Enfant Plaza

LINE ELIMINATION

Discontinue all service.

ALTERNATIVE SERVICE AVAILABLE

Livingston passengers have service on Routes A6 and A8 to Anacostia Station. Air Force and Navy passengers have service on Route W4 to Anacostia Station.



ANACOSTIA HIGH SCHOOL LINE, ROUTES A31, A32, A33

SERVICE AREA

Minnesota Avenue, Good Hope Road, Morris Road

LINE ELIMINATION

Discontinue all service.

ALTERNATIVE SERVICE AVAILABLE

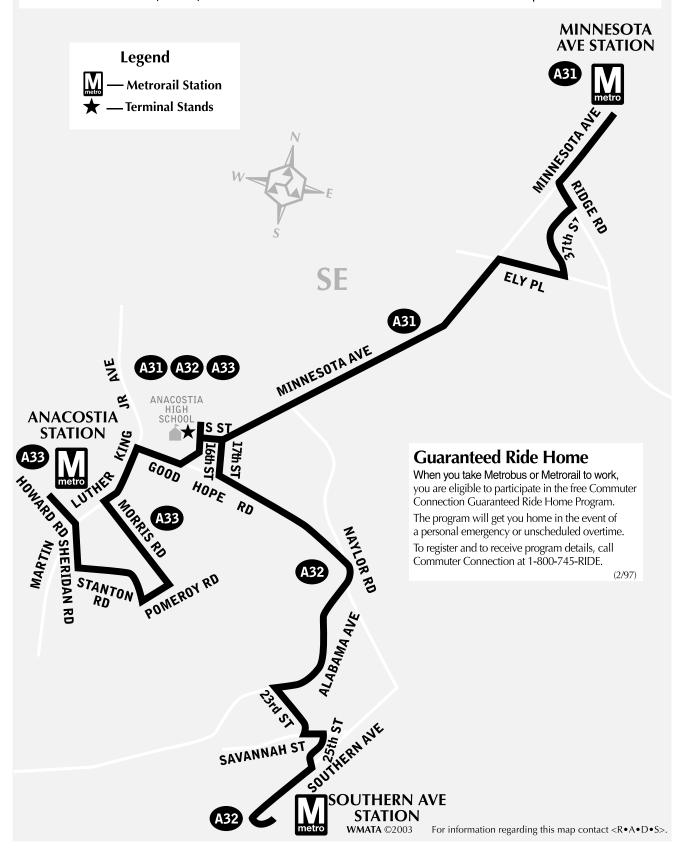
Routes 92, 94, B2, U2, W2

Anacostia High School Routes A31, 32, 33

For route and schedule information

Call 202-637-7000

www.metroopensdoors.com



BLADENSBURG ROAD - ANACOSTIA LINE, ROUTE B2

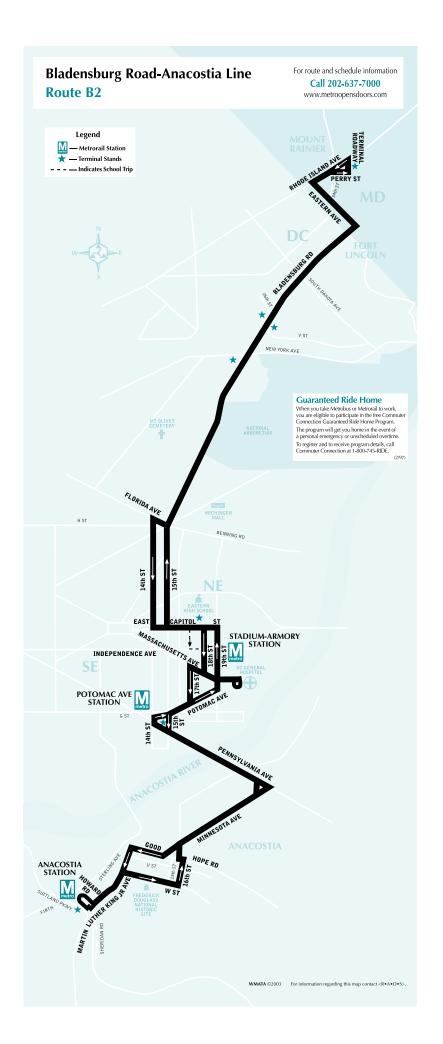
SERVICE AREA

Mount Rainier, Hechinger Mall, Stadium-Armory Station, D.C. General Hospital, Fairlawn, Anacostia

WEEKEND LATE NIGHT SERVICE

Discontinue late Friday night trips leaving Mount Rainier at 1:15, 1:45, and 2:15 a.m. and leaving Anacostia at 1:24, 1:54, 2:24, and 2:54 a.m. Discontinue late Saturday night trips leaving Mount Rainier at 1:15, 1:45, and 2:15 a.m. and leaving Anacostia at 1:30, 1:56, 2:26, and 2:56 a.m.

ALTERNATIVE SERVICE AVAILABLE



FORT LINCOLN SHUTTLE LINE, ROUTE B8 ONLY

SERVICE AREA

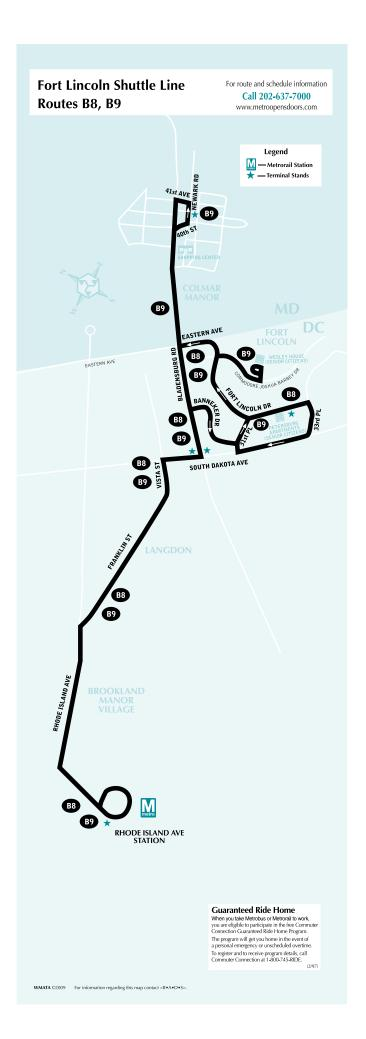
Colmar Manor, Fort Lincoln, Langdon, Brookland Manor, Rhode Island Ave-Brentwood Station

HEADWAY CHANGE / TRIP ELIMINATION

Reduce the frequency of a.m. peak period service from 10 minutes to 14 minutes and p.m. peak period service from 13 minutes to 18 minutes.

ALTERNATIVE SERVICE AVAILABLE

All stops would continue to be served, but passengers would have a longer wait for a bus.



BROOKLAND EDUCATION CAMPUS LINE, ROUTE B51

SERVICE AREA

Michigan Park

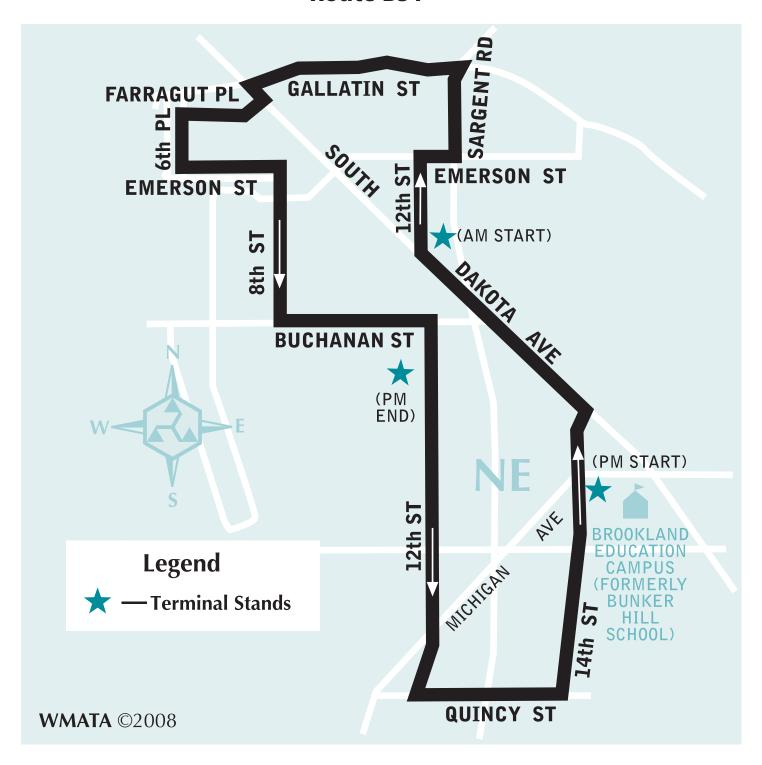
LINE ELIMINATION

Discontinue all service.

ALTERNATIVE SERVICE AVAILABLE

Routes 80, E2, R4

Brookland Education Campus Line Route B51



CAPITOL HILL CLUSTER LINE, ROUTE C40

SERVICE AREA

Watkins Elementary School Peabody Elementary School

LINE ELIMINATION

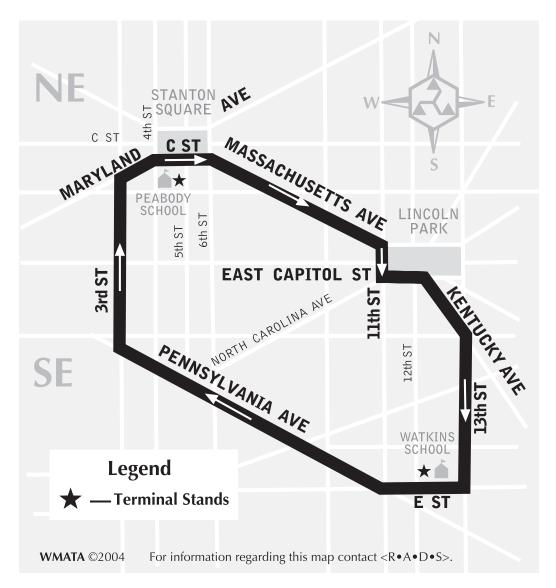
Discontinue all service.

ALTERNATIVE SERVICE AVAILABLE

Routes 32, 34, 36, 90, 92

C40

Capitol Hill Cluster Line



Monday thru Friday Northbound -Lunes a viernes hacia el norte

Route Number	E & 12th Sts. SE (Watkins Elementary School)	C & 5th Sts. NE (South side of Stanton Square) (PEABODY ELEMENTARY SCHOOL)
AM Ser	vice — Servicio ma	atutino
• C40	8:29	8:35
PM Serv	ice — Servicio ves	pertino
• C40	3:26	3:32
• C40	3:26	3:32

 Trip operates only when public school is open.
 El recorrido se realiza solamente cuando están abiertas las escuelas públicas.

Monday thru Friday Southbound – Lunes a viernes hacia el sur

	C & 5th Sts.			
NE (South side of Stanton				
	Square)	E & 12th Sts. SE		
	(Peabody	(WATKINS		
Route	Elementary	ELEMENTARY		
Number	School)	SCHOOL)		
AM Service — Servicio matutino				
• C40	8:20	8:26		
• C40	8:30	8:36		
PM Service — Servicio vespertino				
• C40	3:16	3:22		

 Trip operates only when public school is open.
 El recorrido se realiza solamente cuando están abiertas las escuelas públicas.

GLOVER PARK - DUPONT CIRCLE LINE, ROUTE D2

SERVICE AREA

Glover Park, Burleith, Georgetown, Dupont Circle

WEEKEND LATE NIGHT SERVICE

Discontinue late Friday night trips leaving Dupont Circle at 1:24, 2:04, 2:44, and 3:04 a.m. Discontinue late Saturday night trips leaving Dupont Circle at 1:35, 2:15, 2:55, and 3:35 a.m.

ALTERNATIVE SERVICE AVAILABLE

Glover Park-Federal Triangle Line Route D1 Glover Park-Dupont Circle Line Route D2 For route and schedule information Call 202-637-7000 39th www.metroopensdoors.com GEORGETOWN R 37th ST TUNLAW RD D1, D2 R 35th ST WHITEHAVEN PKWY Legend — Metrorail Station - Terminal Stands WISCONSIN AVE Guaranteed Ride Home When you take Metrobus or Metrorail to work, you are eligible to participate in the free Commuter Connection Guaranteed Ride Home Program. The program will get you home in the event of D1, D2 a personal emergency or unscheduled overtime. To register and to receive program details, call Commuter Connection at 1-800-745-RIDE. 22nd ST DUPONT CIRCLE **STATION** CONNECTICUT AVE FARRAGUT NA/FST **FARRAGUT NORTH** DUPONT CIRCLE **STATION STATION CONSTITUTION AVE** D1 FEDERAL TRIANGLE **STATION** S 13th ST 12th S **METRO** 10th ST **CENTER WMATA** ©2009 For information regarding this map contact $< R \cdot A \cdot D \cdot S >$. **STATION**

HOSPITAL CENTER LINE, ROUTE D8

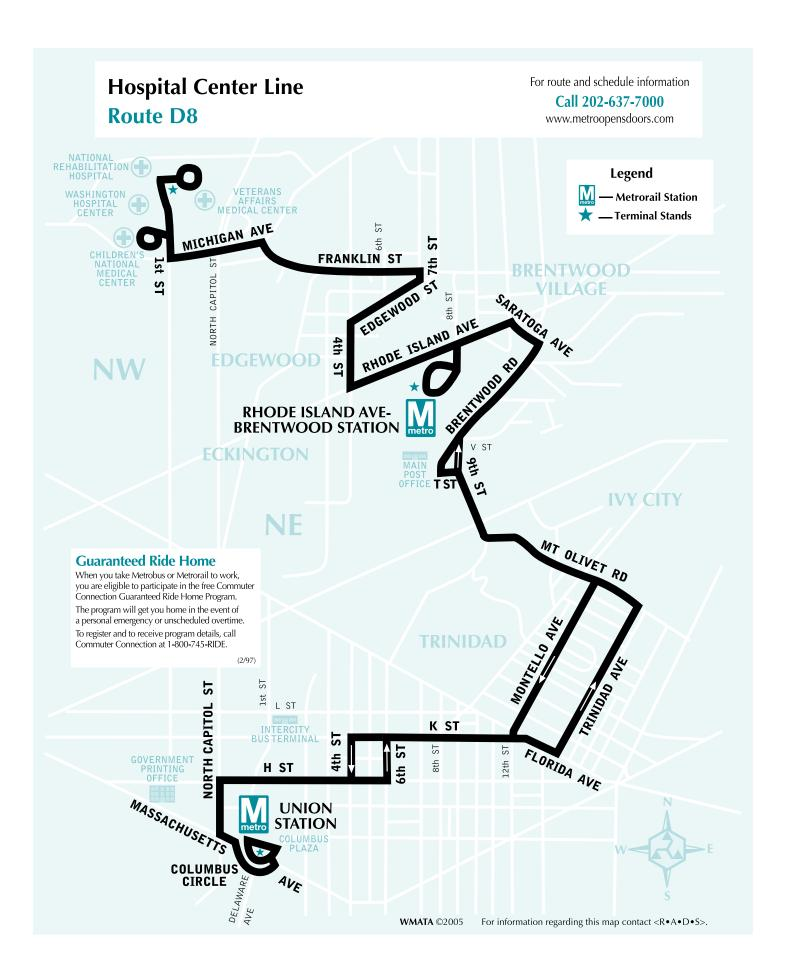
SERVICE AREA

Veterans Affairs Medical Center, Washington Hospital Center, Edgewood, Rhode Island Shopping Center, Trinidad, Union Station

WEEKEND LATE NIGHT SERVICE

Discontinue late Friday night trips leaving Veterans Affairs Medical Center at 12:46, 1:16, 1:46, and 2:16 a.m. and leaving Union Station at 1:00, 1:30, 2:00, 2:30, and 3:00 a.m. Discontinue late Saturday night trips leaving Veterans Affairs Medical Center at 12:46, 1:16, 1:46, and 2:16 a.m. and leaving Union Station at 1:00, 1:30, 2:00, 2:30, and 3:00 a.m.

ALTERNATIVE SERVICE AVAILABLE



DEAL JUNIOR HIGH SCHOOL LINE, ROUTES D31, D32, D33, D34

SERVICE AREA

16th Street NW, 14th & Colorado NW, Columbia Heights, Mount Pleasant

LINE ELIMINATION

Discontinue all service.

ALTERNATIVE SERVICE AVAILABLE

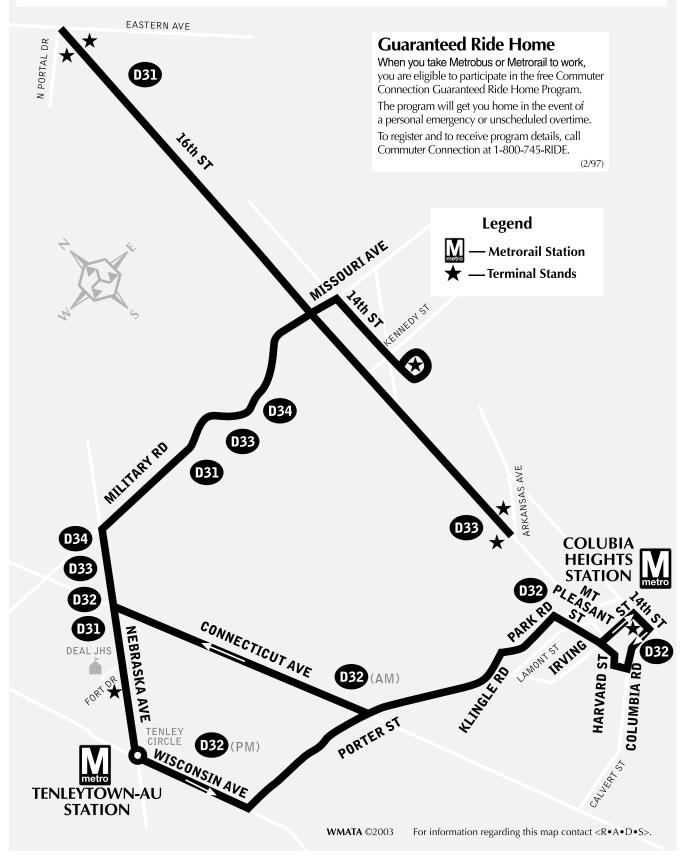
Routes H3, H4, M4, S2, S4, Metrorail

Deal Junior High School Routes D31, 32, 33, 34

For route and schedule information

Call 202-637-7000

www.metroopensdoors.com



DUKE ELLINGTON SCHOOL OF THE ARTS LINE, ROUTE D51

SERVICE AREA

Congress Heights, Fairfax Village, L'Enfant Square SE

LINE ELIMINATION

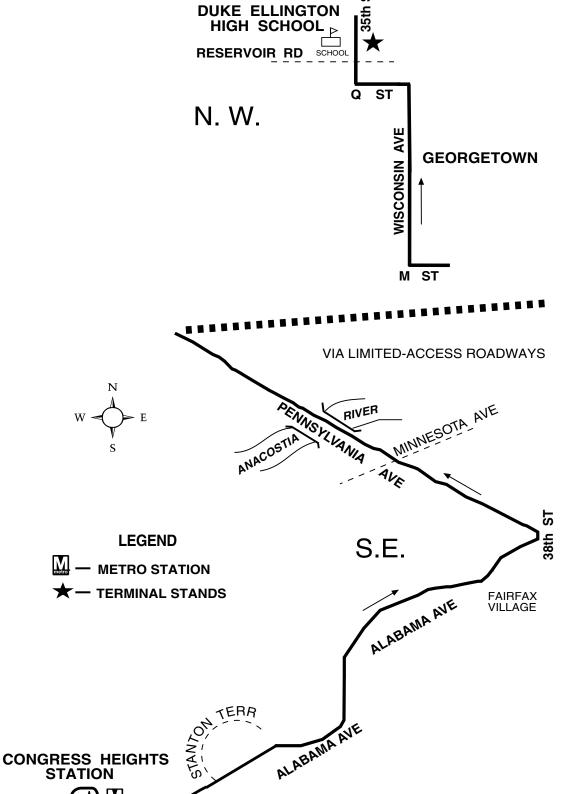
Discontinue all service.

ALTERNATIVE SERVICE AVAILABLE

Routes 32, 39, 92, D2, D6, Metrorail

Duke Ellington School of the Arts

ROUTE D51



CHEVY CHASE LINE, ROUTE E6

SERVICE AREA

Friendship Heights, Chevy Chase - D.C., Pinehurst Circle, Hawthorne, Knollwood Retirement Home

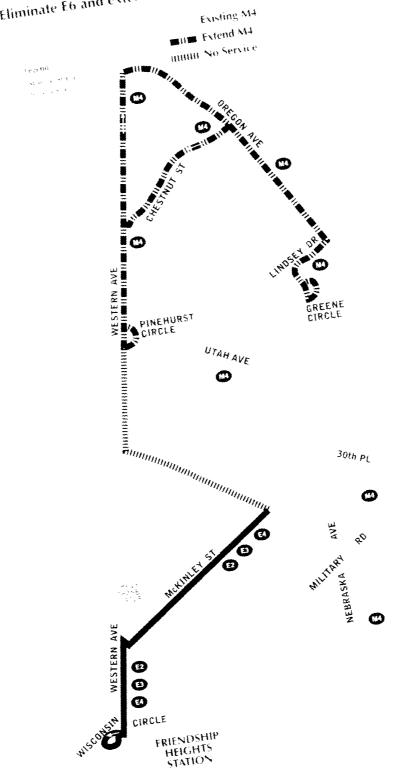
RESTRUCTURE SERVICE

Discontinue all service. (See alternative service available described below.)

ALTERNATIVE SERVICE AVAILABLE

Passengers on McKinley Street and Western Avenue have service on Routes E2, E3, E4. Passengers between Pinehurst Circle and Knollwood would be served by the proposed extension of Route M4, described elsewhere in this docket. There would be no service along Western Avenue and Broad Branch Road between Pinehurst Circle and McKinley Street.

Eliminate E6 and extend M4 to Knollwood



EASTERN HIGH SCHOOL LINE, ROUTE E32

SERVICE AREA

Benning Heights, Fort Dupont

LINE ELIMINATION

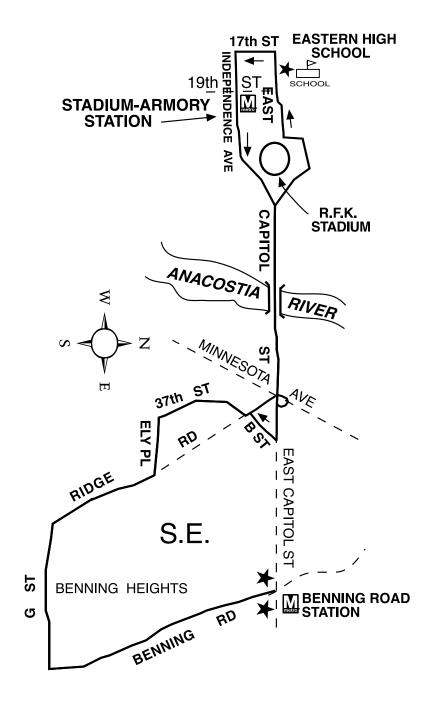
Discontinue all service.

ALTERNATIVE SERVICE AVAILABLE

Routes 96, 97, U5, U6, U8, Metrorail

Eastern High School

ROUTE E32



★ - TERMINAL STANDS

P STREET - LEDROIT PARK LINE, ROUTE G2

SERVICE AREA

Howard University, LeDroit Park, Logan Circle, Dupont Circle, Georgetown, Georgetown University

HEADWAY CHANGE / TRIP ELIMINATION

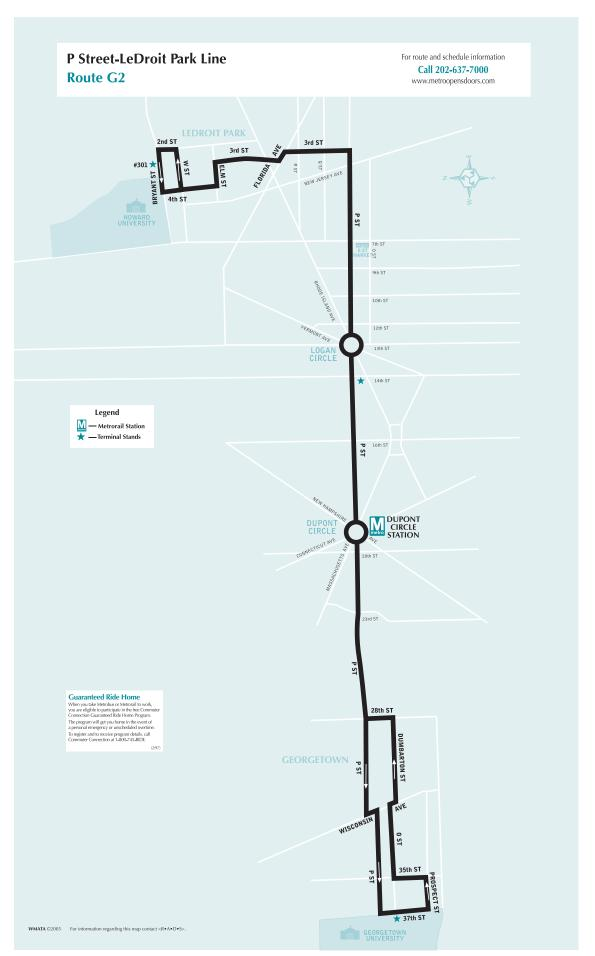
Reduce the frequency of a.m. peak period service from 10 minutes to 11 minutes, p.m. peak period service from 15 minutes to 18 minutes, and Saturday and Sunday service from 30 minutes to 40 minutes.

WEEKEND LATE NIGHT SERVICE

Discontinue late Friday night trips leaving Howard University at 12:19, 12:54, 1:24, 1:54, and 2:24 a.m. and leaving Georgetown University at 12:53, 1:23, 1:53, 2:23, and 2:53 a.m. Discontinue late Saturday night trips leaving Howard University at 12:23, 1:03, 1:39, and 2:15 a.m. and leaving Georgetown University at 12:58, 1:34, 2:10, and 2:46 a.m.

ALTERNATIVE SERVICE AVAILABLE

No alternative service is available for late night trips proposed to be discontinued.



RHODE ISLAND AVENUE LINE, ROUTE G8

SERVICE AREA

Avondale, Woodridge, Brookland, Edgewood, Rhode Island shopping center, Shaw, Washington Convention Center, Farragut Square

HEADWAY CHANGE / TRIP ELIMINATION

Reduce the frequency of a.m. peak period service from 8 minutes to 10 minutes.

WEEKEND LATE NIGHT SERVICE

Discontinue late Friday night trips leaving Avondale at 12:00 and 12:30 a.m. and leaving Farragut Square at 12:44 and 1:14 a.m. Discontinue late Saturday night trips leaving Avondale at 12:01 and 12:31 a.m. and leaving Farragut Square at 12:40 and 1:10 a.m.

ALTERNATIVE SERVICE AVAILABLE

No alternative service is available for late night trips proposed to be discontinued.



BROOKLAND - POTOMAC PARK LINE, ROUTE H1

SERVICE AREA

Brookland, Columbia Heights, Adams Morgan, Dupont Circle, Foggy Bottom, Potomac Park, State Department

LINE ELIMINATION

Discontinue all service.

ALTERNATIVE SERVICE AVAILABLE

Routes H2, H3, H4 between Brookland-CUA Station and Columbia Heights. Routes 42 and 43 between Columbia Heights and Dupont Circle. Route L1 between Dupont Circle and Potomac Park.

Brookland-Potomac Park Line Route H1

For route and schedule information Call 202-637-7000 www.metroopensdoors.com



CROSSTOWN LINE, ROUTES H2, H3, H4

SERVICE AREA

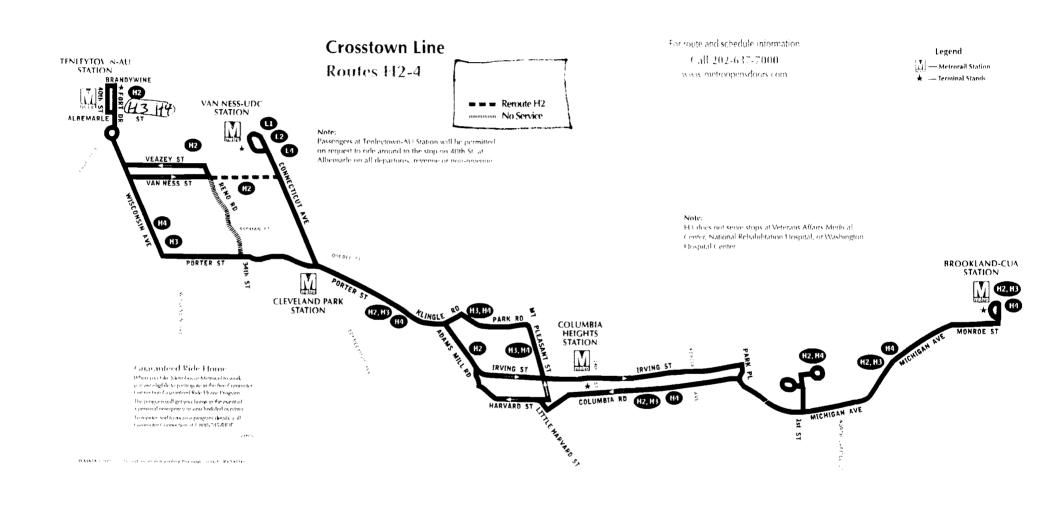
Brookland, Veterans Affairs Medical Center, Washington Hospital Center, Columbia Heights, Mount Pleasant, Cleveland Park, Van Ness-UDC Station, Tenleytown-AU Station

RESTRUCTURE SERVICE

Discontinue Route H2 between the intersection of Connecticut Avenue & Van Ness Street NW and Van Ness-UDC Station and reroute to Tenleytown-AU Station via Van Ness Street, Reno Road, Veazey Street, and Wisconsin Avenue, replacing the current N8 route which is proposed to be discontinued. Reroute H3 between the intersections of Porter Street & Reno Road NW and Wisconsin Avenue & Veazey Street NW via Porter Street and Wisconsin Avenue, following the current H4 route.

ALTERNATIVE SERVICE AVAILABLE

There would be no alternative service on Reno Road NW between Van Ness and Porter Streets.



BROOKLAND - FORT LINCOLN LINE, ROUTE H6

SERVICE AREA

Fort Lincoln, Langdon, Brookland

HEADWAY CHANGE / TRIP ELIMINATION

Reduce the frequency of weekday service between 9 a.m. and 3 p.m. from 15 minutes to 22-24 minutes.

RESTRUCTURE SERVICE

Reroute in Fort Lincoln to serve Wesley House. Follow the current route from Brookland-CUA Station to the intersection of South Dakota Avenue & Bladensburg Road NE, then via Bladensburg Road, Eastern Avenue, Fort Lincoln Drive, Commodore Joshua Barney Drive, Wesley House roadway, Commodore Joshua Barney Drive, Fort Lincoln Drive to the intersection of Fort Lincoln Drive & 31st Place, then continue the current route back to Brookland-CUA Station. Service would be provided from 5 a.m. to 12:30 a.m. Monday thru Saturday and from 6:30 a.m. to 10:30 p.m. on Sunday. The frequency of service would be 12-14 minutes during a.m. and p.m. peak periods and 22-24 minutes off-peak and weekends.

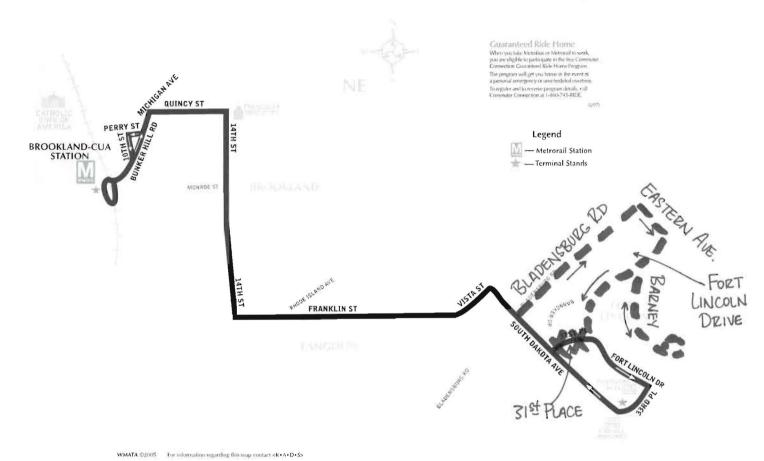
ALTERNATIVE SERVICE AVAILABLE

Stops on 31st Place would not be served by the rerouted H6, but they would continue to be served by Routes B8 and B9. H6 service would be no more than one block away on Fort Lincoln Drive and on South Dakota Avenue.

Brookland-Ft Lincoln Loop Line

Route H6

For route and schedule information Call 202-637-7000 www.metroopensdoors.com



---- - Proposed Reroute xxxx - Proposed to be Discontinued

PARK ROAD - BROOKLAND LINE, ROUTE H8 ONLY

SERVICE AREA

Mount Pleasant, Columbia Heights, Armed Forces Retirement Home, Brookland, Rhode Island Ave-Brentwood Station

HEADWAY CHANGE / TRIP ELIMINATION

Reduce the frequency of a.m. peak period service from 9 minutes to 11 minutes and p.m. peak period service from 12 minutes to 14 minutes.

WEEKEND LATE NIGHT SERVICE

Discontinue late Friday night trips leaving Rhode Island Ave-Brentwood Station at 1:21, 1:56, 2:31, and 3:06 a.m. and leaving Mount Pleasant at 1:18, 1:53, 2:28, and 3:03 a.m. Discontinue late Saturday night trips leaving Rhode Island Ave-Brentwood Station at 1:29, 2:02, 2:35, and 3:08 a.m. and leaving Mount Pleasant at 1:30, 2:03, 2:36, and 3:09 a.m.

ALTERNATIVE SERVICE AVAILABLE

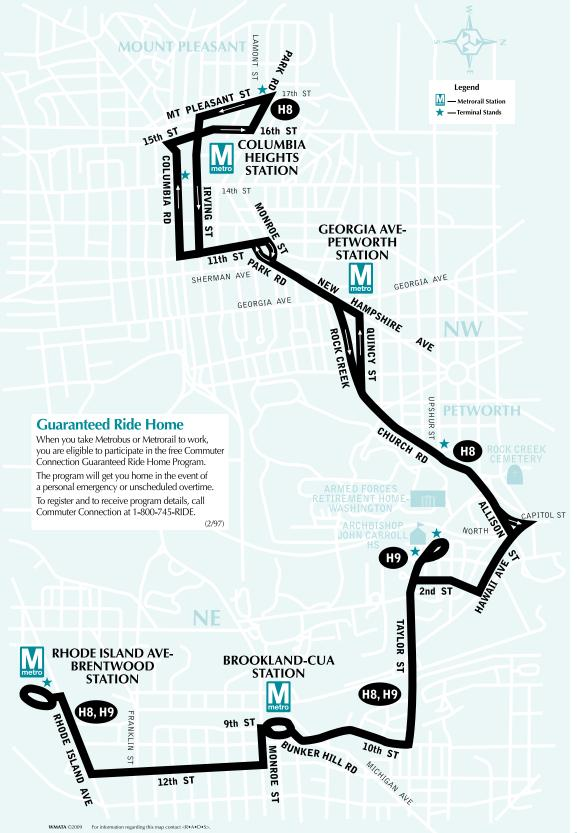
No alternative service is available for late night trips proposed to be discontinued.

Park Road-Brookland Line Routes H8, 9

For route and schedule information

Call 202-637-7000

www.metroopensdoors.com



TAKOMA - WALTER REED LINE, ROUTE K1

SERVICE AREA

Takoma Station, Walter Reed Army Medical Center, Blair Road

LINE ELIMINATION

Discontinue all service.

ALTERNATIVE SERVICE AVAILABLE

Passengers to Walter Reed have service on Routes 52, 53, 54 from Takoma Station and on Routes 70, 71, 79, S2, S4, and S9 from Silver Spring Station. No alternative service is available for Blair Road passengers.

Takoma-Walter Reed Line Route K1

For route and schedule information

Call 202-637-7000

www.metroopensdoors.com



CONNECTICUT AVENUE LINE, ROUTES L1, L2, L4

SERVICE AREA

Chevy Chase Circle, Van Ness-UDC Station, Cleveland Park, Woodley Park, Adams Morgan, Dupont Circle, Farragut Square, McPherson Square, Foggy Bottom, Potomac Park, State Department

HEADWAY CHANGE / TRIP ELIMINATION

Reduce the frequency of a.m. peak period service from 7 minutes to 9 minutes and p.m. peak period service from 5 minutes to 6 minutes.

ROUTE / SEGMENT ELIMINATION

Discontinue all L4 service.

ALTERNATIVE SERVICE AVAILABLE

Most L4 passengers would have service on Route L2. No alternative off-peak service would be available along Connecticut Avenue between Calvert Street and Columbia Road.



FAIRFAX VILLAGE - NAYLOR ROAD LINE, ROUTE M2

SERVICE AREA

Fairfax Village, Naylor Road Station

LINE ELIMINATION

Discontinue all service.

ALTERNATIVE SERVICE AVAILABLE

Route 39 limited-stop to Foggy Bottom, F14 to Naylor Road Station, M6 to Potomac Avenue Station, W4 to Congress Heights and Benning Road Stations.

Fairfax Village-Naylor Road Line For route and schedule information Call 202-637-7000 **Route M2** www.metroopensdoors.com ALABAMA AVE PENNSYLVANIA AVE 38th SUITLANDRD Legend — Metrorail Station -Terminal Stands DC MD **Guaranteed Ride Home** When you take Metrobus or Metrorail to work, you are eligible to participate in the free Commuter Connection Guaranteed Ride Home Program. The program will get you home in the event of a personal emergency or unscheduled overtime. To register and to receive program details, call Commuter Connection at 1-800-745-RIDE. **NAYLOR ROAD** (2/97) **STATION WMATA** ©2005 For information regarding this map contact $< R \cdot A \cdot D \cdot S >$.

NEBRASKA AVENUE LINE, ROUTE M4

SERVICE AREA

Pinehurst Circle, Tenleytown, American University, Sibley Hospital, Palisades

HEADWAY CHANGE / TRIP ELIMINATION

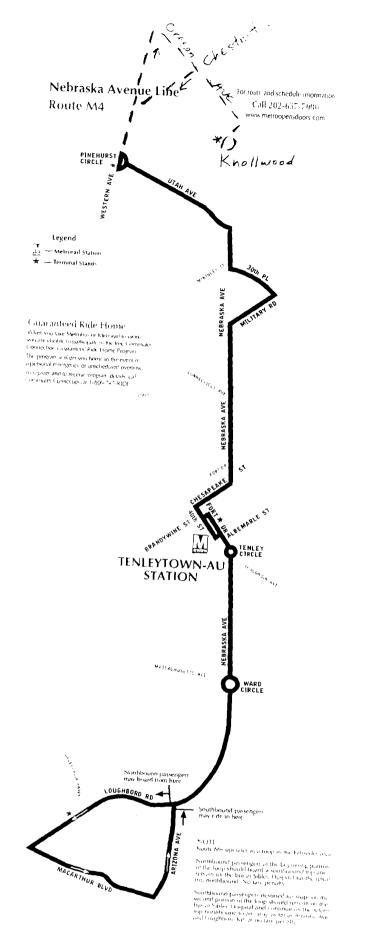
Reduce the off-peak frequency of service from 30 minutes to 40 minutes.

RESTRUCTURE SERVICE

Extend the route from Pinehurst Circle to Knollwood Retirement Home via Western and Oregon Avenues, following the current E6 routing and replacing this portion of the E6 route, which is proposed to be discontinued. There would be no change in the span of service.

ALTERNATIVE SERVICE AVAILABLE

All M4 stops would continue to be served, but off-peak passengers would have a longer wait for a bus.



Extended Service -----

M4 extension to Knollwood

WATALL THE TO MESON HOR OF HEAT HE TO SEE THE TABLE TO

MCKINLEY HIGH SCHOOL LINE, ROUTE M31

SERVICE AREA

Rhode Island Ave-Brentwood Station, McKinley High School

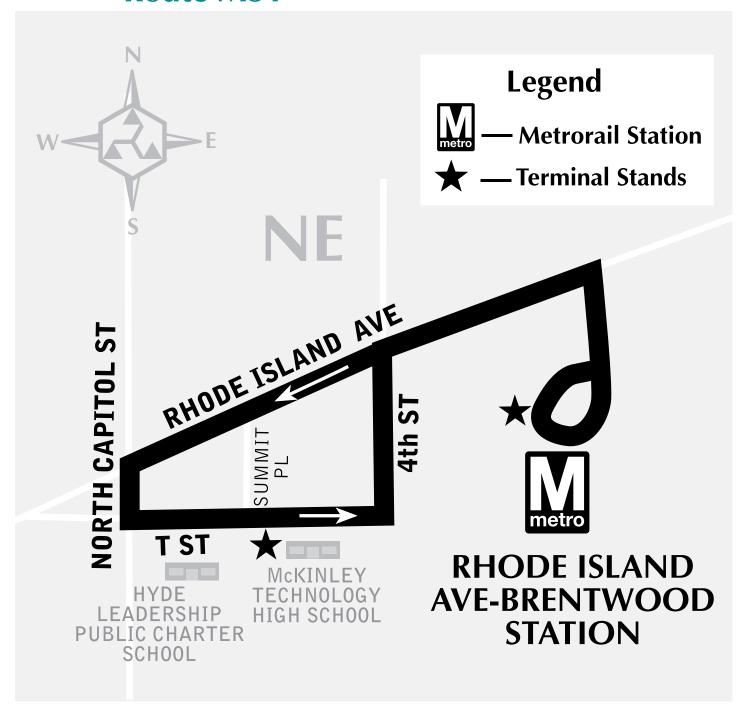
LINE ELIMINATION

Discontinue all service

ALTERNATIVE SERVICE AVAILABLE

Routes 80, G8, P6

McKinley High School Line Route M31



MASSACHUSETTS AVENUE LINE, ROUTES N2, N3, N4, N6

SERVICE AREA

Friendship Heights Station, Tenleytown-AU Station, American University Park, Spring Valley, American University, Wesley Heights, Berkshire Apartments, Massachusetts Avenue Heights, Dupont Circle, Farragut Square, Foggy Bottom, Federal Triangle

HEADWAY CHANGE / TRIP ELIMINATION

Reduce the frequency of Saturday service from 24 minutes to 30 minutes.

ROUTE / SEGMENT ELIMINATION

Discontinue all N3 service.

RESTRUCTURE SERVICE

On weekdays between 9 a.m. and 4 p.m., discontinue Routes N2 and N4 and replace with Route N6 trips between Friendship Heights and Farragut Square at a frequency of every 20-22 minutes. Reroute N2 between Friendship Heights and Ward Circle via Western and Massachusetts Avenues to follow the current N4 routing.

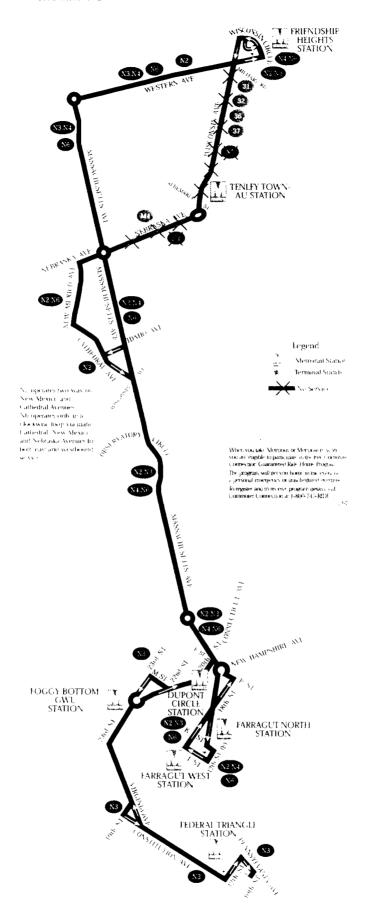
ALTERNATIVE SERVICE AVAILABLE

All N2 and N4 stops will continue to be served by N6 with two exceptions:

- 1. On Cathedral and New Mexico Avenues, eastbound N6 trips will serve stops on the opposite side of the street from eastbound N2 stops.
- 2. N2 stops on Wisconsin and Nebraska Avenues will not be served by N6. Alternative service is available on Wisconsin Avenue on Routes 31, 32, 36, 37. Alternative service is available on Nebraska Avenue on Route M4.

N3 alternative service is available on N2 and N4 between Friendship Heights and Dupont Circle and on L1 between Dupont Circle and Potomac Park.

Reroute N2



VAN NESS - WESLEY HEIGHTS LOOP LINE, ROUTE N8

SERVICE AREA

Van Ness-UDC Station, Tenleytown, American University Park, Spring Valley, American University, Wesley Heights, Glover Park

LINE ELIMINATION

Discontinue all service.

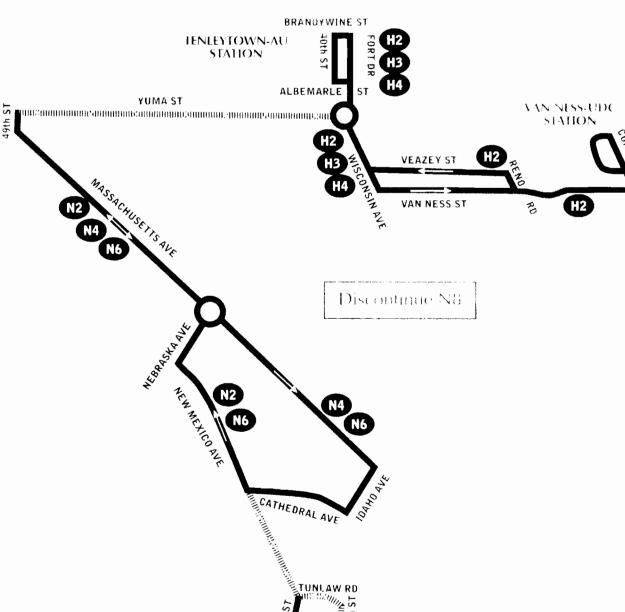
ALTERNATIVE SERVICE AVAILABLE

Service between Van Ness-UDC and Tenleytown-AU Stations would be provided by the proposed rerouting of H2, described elsewhere in this docket. Service in the Massachusetts Avenue corridor would be provided by the proposed rerouting of N2, described elsewhere in this docket, and by Routes N4 and N6. Glover Park is served by Routes D1 and D2. There would be no service on Yuma Street between Wisconsin Avenue and 49th Street or on New Mexico Avenue and Tunlaw Road between Cathedral Avenue and Edmunds Street.

Van Ness-Wesley Heights Loop Line

Legend Meteoral Station

terminal Stands



And the second second fields of the second s

ANACOSTIA - ECKINGTON LINE, ROUTES P2, P6 ONLY

SERVICE AREA

Anacostia Station, Navy Yard, Capitol Hill, Archives, Metro Center, Edgewood, Rhode Island Ave-Brentwood Station

HEADWAY CHANGE / TRIP ELIMINATION

Reduce the frequency of peak period P6 service from 15 minutes to 20 minutes.

ROUTE / SEGMENT ELIMINATION

Discontinue all P2 service.

WEEKEND LATE NIGHT SERVICE

Discontinue late Friday night trips leaving Rhode Island Ave-Brentwood Station at 1:01, 1:31, 2:01, and 2:31 a.m. and leaving Archives at 12:37, 1:07, 1:37, 2:07, and 3:07 a.m. Discontinue late Saturday night trips leaving Rhode Island Ave-Brentwood Station at 12:50, 1:20, 1:50, and 2:20 a.m. and leaving Archives at 12:24, 12:54, 1:24, 1:54, and 2:54 a.m.

ALTERNATIVE SERVICE AVAILABLE

P2 passengers have service between Anacostia and Archives on Route P6, and along M Street SE and SW on Routes V7 and V9. No alternative service is available for late night trips proposed to be discontinued.

(See Routes 70 and 71 elsewhere in this docket for a description of proposed reroute of P6.)



SOUSA MIDDLE SCHOOL LINE, ROUTE S35

SERVICE AREA

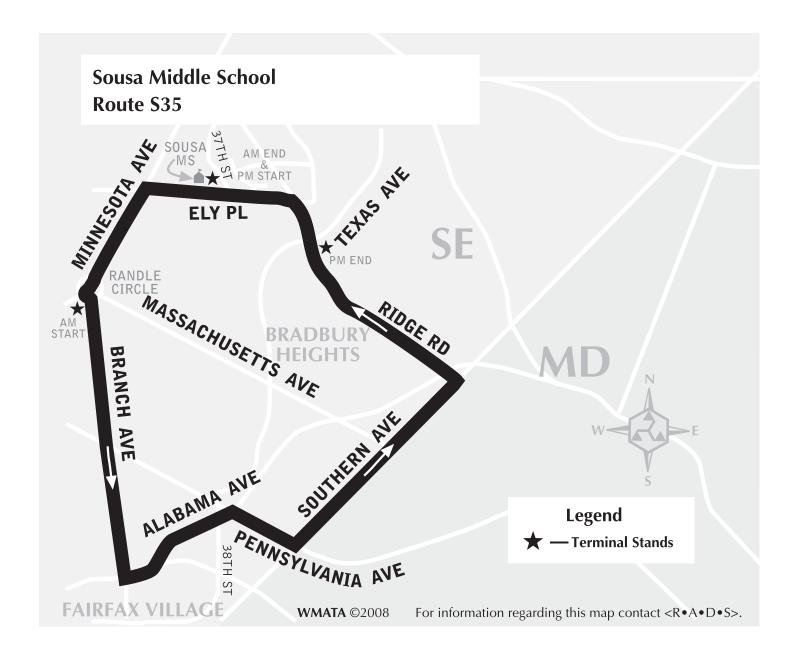
Randle Circle, Fairfax Village

LINE ELIMINATION

Discontinue all service.

ALTERNATIVE SERVICE AVAILABLE

U5, U6, V9, W4



Monday thru Friday Southbound -Lunes a viernes hacia el sur

Route Number	Branch Ave. & Randle Circle SE	Alabama Ave. & 38th St.SE (Fairfax Village)	Ely Pl. SE West of 37th St. (SOUSA MIDDLE SCHOOL)	
AM Service				
• \$35	8:13	8:19	8:30	

 Trip operates only when public school is open.
 El recorrido se realiza solamente cuando están abiertas las escuelas públicas.

Monday thru Friday Northbound -Lunes a viernes hacia el norte

Route Number	Ely Pl. SE West of 37th St. (Sousa Middle School)	Alabama Ave. & 38th St. SE (Fairfax Village)	Ridge Rd. & Texas Ave. SE (BRADBURY HEIGHTS)	
PM Service				
• \$35	3:35	3:46	3:53	

 Trip operates only when public school is open.
 El recorrido se realiza solamente cuando están abiertas las escuelas públicas.

SPINGARN HIGH SCHOOL LINE, ROUTE S41

SERVICE AREA

Rhode Island Ave-Brentwood Station, Brookland Manor

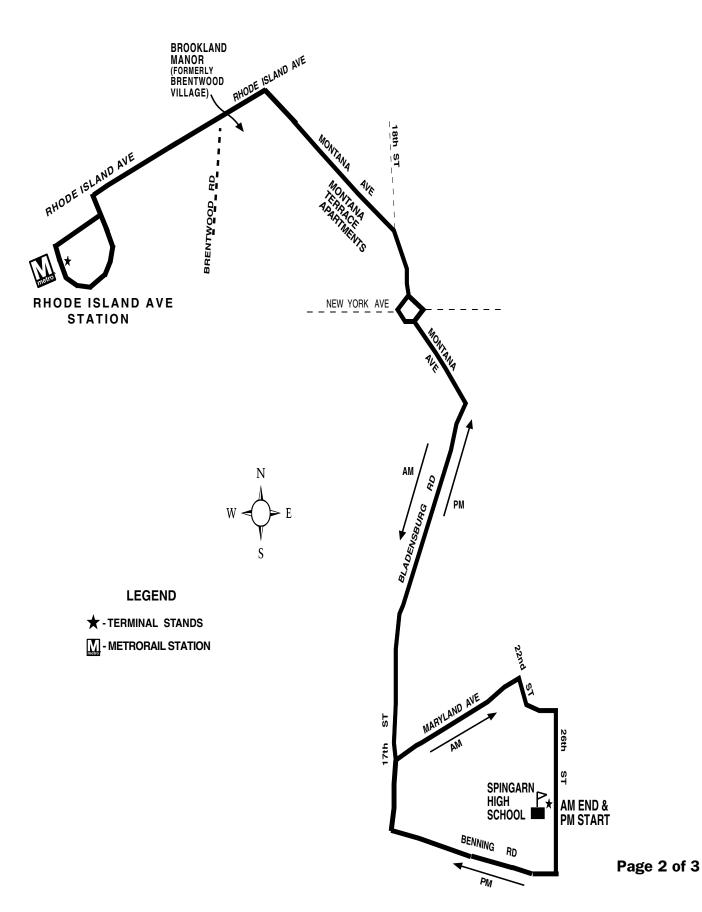
LINE ELIMINATION

Discontinue all service.

ALTERNATIVE SERVICE AVAILABLE

Routes D8, X2

SPINGARN HIGH SCHOOL LINE ROUTE \$41



SHERIFF ROAD - RIVER TERRACE LINE, ROUTE U4

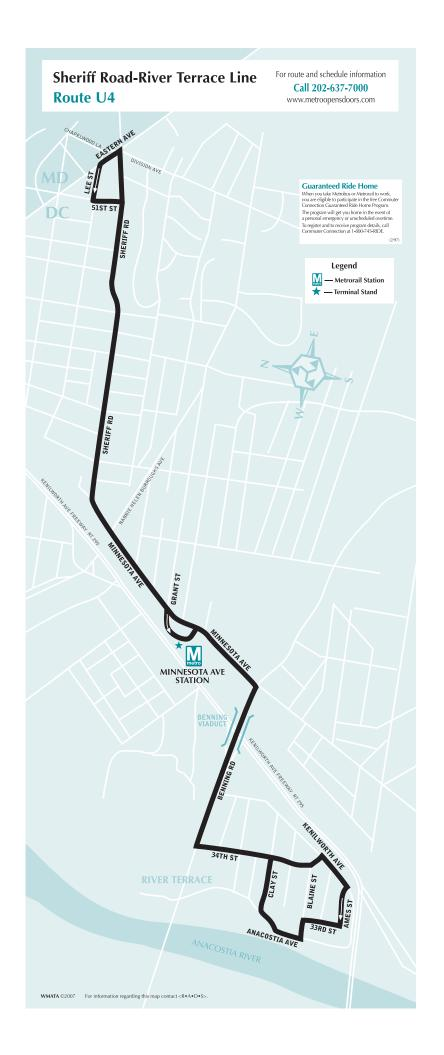
SERVICE AREA

Deanwood, River Terrace, Minnesota Ave Station

WEEKEND LATE NIGHT SERVICE

Discontinue late Friday night trips leaving Minnesota Ave Station at 1:00, 1:30, 2:00, 2:30, 3:00, and 3:30 a.m.

ALTERNATIVE SERVICE AVAILABLE



MAYFAIR - MARSHALL HEIGHTS LINE, ROUTE U5 ONLY

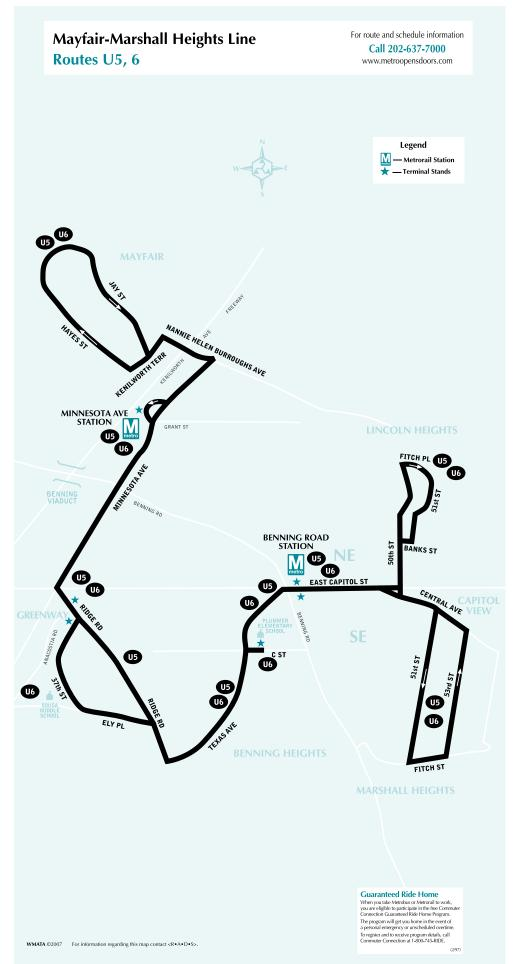
SERVICE AREA

Mayfair, Fort Dupont, Capitol View, Marshall Heights, Lincoln Heights, Minnesota Ave Station

WEEKEND LATE NIGHT SERVICE

Discontinue late Friday night trips leaving Minnesota Ave Station at 1:11, 1:41, 2:11, 2:41, and 3:11 a.m. Discontinue late Saturday night trips leaving Minnesota Ave Station at 1:11, 1:41, 2:11, and 3:11 a.m.

ALTERNATIVE SERVICE AVAILABLE



<u>CAPITOL HEIGHTS - BENNING HEIGHTS LINE, ROUTE U8</u>

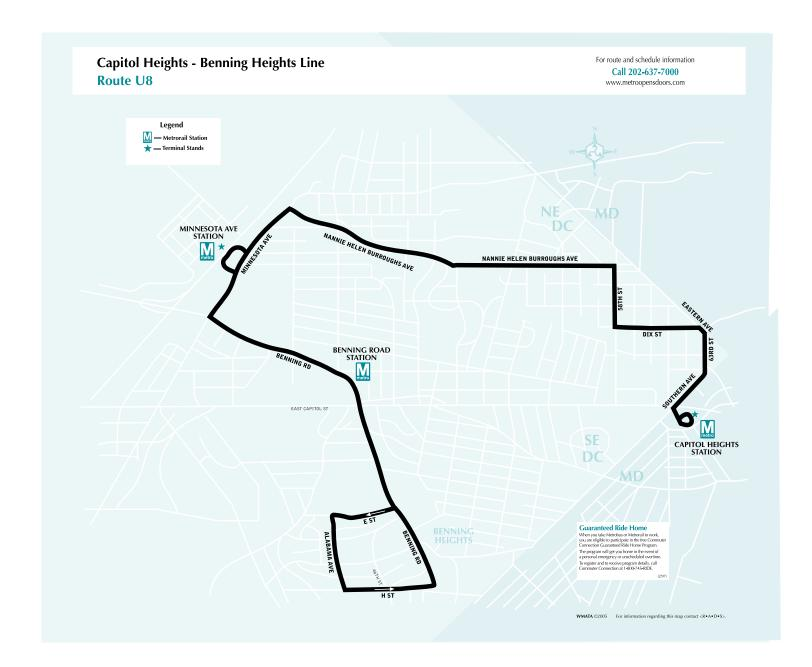
SERVICE AREA

Capitol Heights Station, Seat Pleasant, Nannie Helen Burroughs Avenue, Benning Heights, Minnesota Ave Station

WEEKEND LATE NIGHT SERVICE

Discontinue late Friday night trips leaving Minnesota Ave Station at 2:35 and 3:20 a.m. Discontinue late Saturday night trips leaving Minnesota Ave Station at 2:20 and 3:20 a.m.

ALTERNATIVE SERVICE AVAILABLE



FAIRFAX VILLAGE - L'ENFANT PLAZA LINE, ROUTE V5

SERVICE AREA

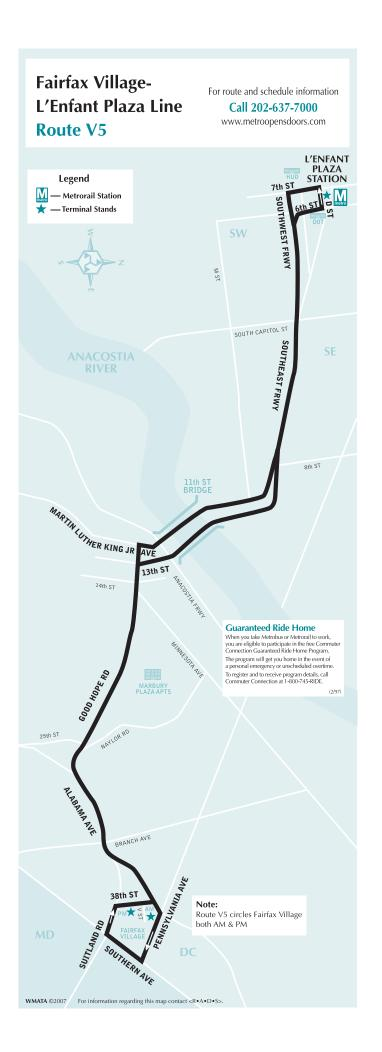
Fairfax Village, Good Hope, Marbury Plaza, Anacostia, L'Enfant Plaza

LINE ELIMINATION

Discontinue all service.

ALTERNATIVE SERVICE AVAILABLE

Route 39 limited-stop to Foggy Bottom, M6 to Potomac Ave Station, W4 to Congress Heights and Benning Road Stations, W6 and W8 to Anacostia Station.



MINNESOTA AVENUE - M STREET LINE, ROUTE V8 ONLY

SERVICE AREA

Deanwood Station, Kenilworth, Minnesota Ave Station, Greenway, Navy Yard, L'Enfant Plaza, Archives

HEADWAY CHANGE / TRIP ELIMINATION

Reduce the frequency of Saturday service from 25 minutes to 35 minutes.

ALTERNATIVE SERVICE AVAILABLE

All stops would continue to be served, but passengers would have a longer wait for a bus.



<u>UNITED MEDICAL CENTER - ANACOSTIA LINE, ROUTES W2, W3</u>

SERVICE AREA

Congress Heights, Villages of Parklands, Naylor Gardens, Fort Stanton, Anacostia, Saint Elizabeth's Hospital, Washington Overlook

HEADWAY CHANGE / TRIP ELIMINATION

Reduce the frequency of Saturday and Sunday service from 30 minutes to 40 minutes.

WEEKEND LATE NIGHT SERVICE

Discontinue late Friday night trips leaving United Medical Center at 12:18, 12:58, 1:40, 2:15, and 2:50 a.m. and leaving Anacostia Station at 12:57, 1:32, 2:07, 2:50, and 3:30 a.m. Discontinue late Saturday night trips leaving United Medical Center at 12:07, 12:42, 1:17, 1:52, 2:27, and 3:00 a.m. and leaving Anacostia Station at 1:10, 1:45, 2:20, 2:55, and 3:30 a.m.

ALTERNATIVE SERVICE AVAILABLE

United Medical Center-Anacostia Line For route and schedule information Call 202-637-7000 Routes W2,3 www.metroopensdoors.com Legend — Metrorail Station - Terminal Stands **BARRY FARMS** UNINER RO ANACOSTIA STATION ERIE ST ANACOSTIA MUSEUM W2, W3 **IRVING ST** GARFIELD S PM TERMINAL CONGRESS HEIGHTS STATION MA AVE ALABAMA MALCOLM X AVE MISSISSIPPI AVE AM TERMINAL **CONGRESS HT** UNITED MEDICAL CENTER NOTE: USE ALTERNATE ROUTE THROUGH MEDICAL CENTER **Guaranteed Ride Home** BETWEEN 8:00PM and 6:00AM When you take Metrobus or Metrorail to work, UNITED MEDICAL CENTER you are eligible to participate in the free Commuter Connection Guaranteed Ride Home Program. MEDICAL CENTER S RDWY_S The program will get you home in the event of **EAST RDWY** a personal emergency or unscheduled overtime. To register and to receive program details, call Commuter Connection at 1-800-745-RIDE. (2/97)SOUTHERN AVE

GARFIELD - ANACOSTIA LOOP LINE, ROUTES W6, W8

SERVICE AREA

Naylor & Good Hope Roads SE, Garfield, Stanton Road, Marbury Plaza, Anacostia

WEEKEND LATE NIGHT SERVICE

Discontinue late Friday and Saturday night W6 trips leaving Anacostia Station at 1:00, 1:30, 2:10, 2:50, and 3:30 a.m. and W8 trips leaving Anacostia Station at 12:45, 1:15, 1:55, 2:35, and 3:15 a.m.

ALTERNATIVE SERVICE AVAILABLE

Garfield-Anacostia Loop Line Routes W6,8

For route and schedule information

Call 202-637-7000

www.metroopensdoors.com



WILSON HIGH SCHOOL LINE, ROUTES W45, W47

SERVICE AREA

16th Street NW, 14th & Colorado NW, Columbia Heights, Mount Pleasant

LINE ELIMINATION

Discontinue all service.

ALTERNATIVE SERVICE AVAILABLE

H3, H4, M4, S2, S4, Metrorail



BENNING ROAD LINE, ROUTE X3 ONLY

SERVICE AREA

Minnesota Ave Station, Benning Road, Hechinger Mall, Gallaudet University, Reeves Center, Adams Morgan, Woodley Park, McLean Gardens

ROUTE / SEGMENT ELIMINATION

Discontinue all X3 service.

ALTERNATIVE SERVICE AVAILABLE

Routes X1, X2, and proposed new X9 with a transfer to Routes 90, 92, 96. (The operating cost savings from elimination of X3 would be used to support implementation of a new limited-stop Route X9 operating between Capitol Heights Station and Metro Center.)

Benning Road Line For route and schedule information Call 202-637-7000 **Routes X1,3** www.metroopensdoors.com MINNESOTA AVE **STATION** Legend — Metrorail Station Terminal Stands BLADENSBURG RD **Guaranteed Ride Home** When you take Metrobus or Metrorail to work, you are eligible to participate in the free Commuter Connection Guaranteed Ride Home Program. 16th ST The program will get you home in the event of 15th ST a personal emergency or unscheduled overtime. To register and to receive program details, call **X1** Commuter Connection at 1-800-745-RIDE. 8th ST **NEW YORK AVE-**FLORIDA AVE-GALLAUDET U **STATION** NORTH CAPITOL ST GEORGIA AVE 7th ST **U ST/AFRICAN-AMER CIVIL** WAR MEMORIAL/CARDOZO STATION FEDERAL 10th 13th ST TRIANGLE 14th ST **STATION** 16th ST VIREINIA AVE 18th ST POTOMAC WOODLEYPARK-ZOO/ **PARK ADAMS MORGAN STATION** MORGAN A.M. END ★ P.M. START CONNECTICUT AVE 29th ST ST

WMATA ©2005

McLEAN GARDENS

For information regarding this map contact $< R \cdot A \cdot D \cdot S >$.