Appendix A Agency Correspondence

November 2012 Appendix A



U.S. Department of Transportation Federal Transit Administration REGION III Delaware, District of Columbia, Maryland, Pennsylvania, Virginia, West Virginia 1760 Market Street Suite 500 Philadelphia, PA 19103-4124 215-656-7100 215-656-7260 (fax)

APR 1 4 2011

Ms. Elizabeth Cole Maryland Historical Trust/MDP Office of Preservation Services 100 Community Place Crownsville, Maryland 21032-2023

Re: Section 106 Concurrence

WMATA Southern Avenue Bus Garage Replacement

Prince George's County, Maryland

Dear Ms. Cole:

The Washington Metropolitan Area Transit Authority (WMATA), in cooperation with the Federal Transit Administration (FTA), is preparing to undertake a federal-aid project: to construct a new bus operation and maintenance facility in Prince George's County, Maryland. Two alternative sites are currently being considered, as well as rebuilding and expanding the facility at the existing site. As part of this undertaking, WMATA and FTA have made an effort to identify historic properties that could be affected by the proposed action and to fully assess those effects.

WMATA retained AECOM, Inc. to assist them with the technical aspects of the Section 106 process. AECOM prepared a Project Review Form which includes a project description, Area of Potential Effect, and analyzes the project's effects, and is enclosed with this letter. FTA has reviewed this information and is providing the Maryland Historical Trust/MDP (MHT) an opportunity to comment on these determinations of eligibility of and findings of effect on these properties pursuant to Section 106 of the National Historic Preservation Act of 1966, as amended.

FTA requests that MHT review this material with attachments, and providing you agree with the determinations of eligibility and findings of effect contained herein, provide your written concurrence to Letitia A. Thompson, Regional Administrator. If you have any further questions, please contact Ms. Melissa Barlow by telephone at (202) 219-3565 or by email at melissa.barlow@dot.gov.

Sincerely,

Letitia A. Thompson Regional Administrator

Enclosures



PROJECT REVIEW FORM

MHT USE ONLY

The project will have **ADVERSE EFFECTS** on historic properties

Request for Comments from the Maryland Historical Trust/ MDSHPO on State and Federal Undertakings

Date Received: Log Number:

Section A: Gene	eral Project In	formation	Submit hard copy of Beth Cole, MHT, 100					Print Form
Project Name	Southern Ave	enue Bus Gar	arage Replacement Project County Prince George's					
☐ This is a new	This is a new submittal OR This is additional information related Project Log Number: 200901347							
Section B: Prim	ary Contact Ir	nformation						
Contact Name	Melissa Barlo	elissa Barlow Company/Agency FTA						
Mailing Address	1990 K Street	990 K Street, NW, Suite 510						
City	Washington	State District of Columbia Zip 20006						
Email	melissa.barlo	w@dot.gov		Phone Number	+1 (202) 219-3565	Ext.	
Section C: Desc	ription of Uno	dertaking						
Location - Attac	h a map, pref	erably a sect	ion of a USGS quad, s	howing the location	and b	oundaries of the	projec	:t
Address See Co	ontinuation Sh	eet			City	/Vicinity Princ	e Georg	ge's County
this project (e.g. Bond Bill		Agency/Program/Permit Name			Project/Permit/Tracking Number (if applicable)			
		Federal Transit Administration (FTA)						
		Washington Metropolitan Area Transit Authori						
permit; etc.).								
Proposed Work	- Attach proj	ect descripti	on, scope of work, site	plans / drawings				
This project inclu	udes (check all	applicable):	New Construct	ion 🗵 Demolition		Remodeling/Rel	habilita	ition
This project invo	lves: Sta	te or Federa	Rehabilitation Tax Cr	edits				
	☐ Pro	perties subj	ect to an easement he	ld by MHT, MET, or a	anothe	r entity		
Section D: Ident	tification of H	istoric Prope	erties					
This project invo	_ ··~r		nated as historic by a ory of Historic Proper		isted ir	n the National R	egister,	or included in
Pro	operty/District	Name						
The subject prop	erty 🔀 has	has not	been the subject of pro	evious archeological,	archite	ectural, or historic	al inves	tigations.
Please describe			pared and submitted "R nmental Assessment" to					nce George's
Attachments	⊠ Map	× Project	Description/Scope of	Work 🔀 Site P	lans/Dr	rawings		
Photographs - Attach prints or digital photographs showing the project site including images of all buildings and structures, preferably keyed to a site plan								
Conditions - Attach a brief description of past and present conditions of the project area (wooded, mined, developed, agricultural uses, etc) including construction dates of buildings, if known.								
MHT Determina	•	Reviewer:				Date:		
			area of potential effect	The project will have			H CONE	OITIONS
The project wi	II have NO EFFE	CT on historic	properties	MHT REQUESTS ADD	DITIONA	AL INFORMATION		

The project will have **NO ADVERSE EFFECT** on historic properties

Project Description

The Washington Metropolitan Area Transit Authority (WMATA) is considering the replacement of the existing Southern Avenue Bus Garage, located at the intersection of Southern Avenue and Marlboro Pike, in the area of Prince George's County, Maryland. The replacement of the Southern Avenue Bus Garage will enable the continuation and improvement of bus service to communities throughout the southern portion of Prince George's County, Maryland, and the District of Columbia by accommodating modern Metrobuses and providing for recent and future increases in system capacity. This action would further the vision and existing plans adopted by WMATA by supporting Metrobus ridership growth and network expansion. The project would be funded, in part, by a grant from the Federal Transit Administration (FTA).

Program Requirements

The new facility would have the capacity to accommodate a fleet of up to 250 Metrobuses, including up to 20 articulated buses. In addition to parking and storage facilities for the Metrobuses, other program requirements in the new facility include the following:

- Maintenance and administrative building:
- Employee parking;
- Service lane facility where fueling, washing and fare box collections are conducted;
- Compressed natural gas (CNG) fueling facility;
- Perimeter and other landscaping;
- Security fencing or other security measures; and
- Storm water management measures.

Existing Facility

The existing facility is approximately 5.9 acres in size and is located at the intersection of Southern Avenue and Marlboro Pike in Prince George's County, Maryland (See Figure 4). The garage was built in 1922, and owned by a private bus company for nearly half a century. In 1973, WMATA acquired the facility through its purchase of multiple private bus companies operating in the Washington metropolitan area. In 2000, WMATA refurbished the facility.

The existing facility includes a single maintenance building that extends from Southern Avenue to Boones Hill Road. Asphalt-paved employee parking and bus storage are also located on site. The maintenance building contains fueling, fare box collection and washing facilities on the eastern end, as well as the maintenance bays, offices, and a bus operators' lounge. The westernmost portion of the building, adjacent to Southern Avenue, is unoccupied. Boones Hill Road is used as an entrance and exit for all Metrobuses. An emergency entrance/exit is provided at the end of Pear Street.

Proposed Alternatives

Three alternatives for the replacement of the Southern Avenue Bus Garage have been identified. WMATA is considering two private sector developer proposals to develop a new bus operations and maintenance facility at two alternative site locations, as well as a third option of rebuilding the facilities at the existing site. The three alternative locations under consideration are described below. See Figure 1 for a location map and proposed boundaries of the three alternatives.

Alternative A (Rena Road)

Alternative A is approximately 36 acres in size, located southwest of the intersection of Suitland Parkway and the Capital Beltway (I-95/I-495). The site is currently heavily-wooded and undeveloped (Figure 2).

Alternative B (Westphalia Road)

Alternative B is approximately 52.5 acres in size, located east of the intersection of Suitland Parkway and the Capital Beltway (I-95/I-495). The site consists of a 100,000 square-foot shop and warehouse space, a 50,000 square-foot two-story office space, a two-lane access road, and 295 parking spaces. The building was constructed between 1980 and 1988 (Figure 3).

Alternative C (Existing Facility/Southern Avenue)

Alternative C would rebuild the existing facilities at Southern Avenue on approximately 8.5 acres, expanding the existing facility by about 2.5 acres (Figure 4). This alternative would require the acquisition of some adjacent commercial and residential property.

Maryland Historical Trust Research

Background research was conducted at the Maryland Historical Trust (MHT) to determine previously-identified historic architectural and archaeological resources. A vehicular and pedestrian site visit was conducted by a qualified archaeologist and architectural historian to determine a possible Area of Potential Effects (APE). The preliminary findings are discussed below.

Historic Architectural Resources

Alternative A

A review of files held by MHT found that no National Register-listed or -eligible resource is located within the project boundaries. However, one National Register-eligible resource, the Morningside Historic District is located adjacent to and west of the project boundaries. The Morningside Historic District was determined eligible for listing in the National Register on September 14, 2000¹. The western limit of the APE for the project is immediately adjacent to this historic district (See Figure 2).

Alternative B

A review of files held by MHT found that there is no National Register-listed or -eligible resource within or adjacent to the project boundaries.

Alternative C

Several historic architectural resources were previously identified in May 2009 as part of the *Replacement of the Southern Avenue Bus Garage, Prince George's County, Environmental Assessment*, but none was found to be eligible for listing in the National Register of Historic Places².(MHT Project Log Number 200901347)

Archaeological Resources

Alternative A

The APE for archaeological resources is limited to the area to be directly impacted by construction activities. Field views determined that the APE is currently a wooded area. The majority of the area is located on an upland terrace at the confluence of Henson Creek and an unnamed tributary. The terrace soils are well-drained and are associated with the Sassafras, Grosstown, and Hoghole-Grosstown Complexes. Field views identified no major disturbances within the APE. Based on the condition and location of the APE as well as the soils present, prehistoric potential is considered to be high. Historic

¹ Darsie, Julie 2000 "Morningside National Register Nomination, January 2000. KCI Technologies, Inc., Hunt Valley, Maryland

² WMATA 2009 Replacement of the Southern Avenue Bus Garage, Prince George's County, Environmental Assessment, On file at the Maryland Historical Trust, Crownsville, MD

aerials and USGS maps indicate no previous structures located within the APE, hence, the potential for historic archaeological resources is considered low. No previously-identified archaeological sites are located within the APE and no previous archaeological surveys have been conducted within the APE.

Previously-Identified Archaeological Resources outside of the Project APE

Two archaeological sites have been recorded with MHT within one mile of the proposed APE. They are:

- Belle Chance Site (18PR447)
- Belle Chance Outlying Structures Site (18PR448)

Previous Cultural Resource Surveys Near the APE on File at MHT

Child, Colby Allan Jr. and Christine Heidenrich

2004 Phase I Archeological Investigations for the Proposed Andrews Air Force Base Safety Zone Tree Control Project Prince George's County, Maryland. Typescript. Report PR-307 Final, on file, MHT, Crownsville, MD.

Evans, June

Preliminary Archeological Reconnaissance of Henson Creek Relief and Replacement Sewers, Branches I and J (Contracts 77CT3056A and 77CT3072A), Prince George's County, Maryland. Typescript. Report PR-15, on file, MHT, Crownsville, MD.

Goodwin, James, Jeanne A. Ward, Jason L. Tyler, and Katherine D. Birmingham

A Phase I Archaeological Investigation of the Washington Post (Jemel's Post) Property Prince George's County, Maryland. Typescript. Report PR-506, on file, MHT, Crownsville, MD.

Jones, Lynn, Katherine Farnham and Bryan Corle

2002 Phase IA Survey of Property Along the Suitland Parkway North of Andrews Air Force Base, Prince George's County, Maryland. Typescript. Report PR-287, on file, MHT, Crownsville, MD.

Alternative B

The APE for archaeological resources is limited to the area to be directly impacted by construction activities. Field views determined that the APE contains a modern vacant shop facility. The building and parking lots are surrounded by both landscaped and wooded areas. The majority of the APE is located on an upland landform. A small portion along the western edge of the APE is located within the floodplain of Cabin Creek. The APE from Westphalia Road south to the back of the facility parking lot is mapped as urban soils. This area was likely graded during construction of the facility and its associated access roads, parking lot, and drainage features. Poorly drained, frequently flooded Potobac-Issue Complex floodplain soils run along the western edge of the APE along Cabin Creek. Well-drained upland soils exist within the southern half of the APE stretching from the facility parking lot south to the southern edge of the APE.

The northern half of the APE has suffered disturbances due to the construction of the shop facility and contains a low potential for intact prehistoric resources. However, the southern half of the APE contains relatively undisturbed, well-drained upland soils overlooking Cabin Creek, and therefore, has a high potential for prehistoric resources. Historic aerials and United States Geological Survey (USGS) maps indicate no previous structures located within the APE, hence, the potential for historic archaeological resources is also considered low. No previously-identified archaeological sites are located within the APE and no previous archaeological surveys have been conducted within the APE. Historic aerials also show

that the area was mined for gravel which would reduce significantly the potential for intact archaeological resources in some portions of the APE.

Previously-Identified Archaeological Resources

Eighteen archaeological sites have been recorded with MHT within one mile of the proposed APE. They are:

- Smith Farm O Moore Farmhouse Site (18PR763)
- Smith Farm BB Site (18PR764)
- Smith Farm CC Site (18PR765)
- Smith Farm MM Tayman Farmhouse Site (18PR766)
- Smith Farm MM South Barn Site (18PR767)
- Smith Farm WW Site (18PR769)
- Smith Farm YY Site (18PR770)
- Smith Farm MM Outbuilding Site (18PR772)
- A-S1 Site (18PR843)
- A-S2 Site (18PR844)
- A-S3 Site (18PR845)
- A-S4 Site (18PR846)
- A-S5 Site (18PR847)
- D-S1 Site (18PR848)
- Westphalia Road Site (18PR866)
- Case #3 Site (18PR902)
- Case #4 Site (18PR903)
- Ryon Site (18PR934)

Previous Cultural Resource Surveys Near the APE on File at MHT

Barrett, Thomas

2005 Phase I Archaeological Survey of the Westphalia United Methodist Church Property in Prince George's County, Maryland. Typescript. Report PR-350 Final, on file, MHT, Crownsville, MD.

Patton, Justin S., Amy Barnes, Craig Tuminaro and Carey O'Reilly

2005 Phase I Archaeological Survey and Architectural History Assessment of the Smith Farm Property Prince George's County, Maryland. Typescript. Report PR-365, on file, MHT, Crownsville, MD.

Ward, Jeanne A., and Jason L. Tyler

A Phase I Archaeological Investigation of the Westphalia Road Property Prince George's County, Maryland. Typescript. Report PR-474, on file, MHT, Crownsville, MD.

Alternative C

Alternative C was previously evaluated as part of the Replacement of the Southern Avenue Bus Garage, Prince George's County, Environmental Assessment (WMATA 2009). The report found that there was no previously-identified archaeological site (prehistoric or historic) within the APE. In addition, an evaluation of topographic mapping and previous geotechnical borings provided in the WMATA (2009) report concluded that the APE has a low potential for prehistoric archaeological resources and did not warrant a field investigation. As the APE has not changed since WMATA's 2009 survey, there appears to be little potential for archaeological resources to be present and no further archaeological information is included in this initiation package.

APE Description

Historic Architectural Resources

Alternative A (Rena Road)

As a result of an existing vegetative buffer of mature trees over 85 feet wide, the APE for historic architectural resources is confined to the Limits of Disturbance (LOD) on the north and south sides of the project area. One the east side, the APE follows the LOD line, which is flanked by a modern apartment complex, built between 1963 and 1980. The west side of the project APE abuts the eastern boundary of the National Register-eligible Morningside Historic District. The buildings in this section of the historic district date between 1955 (Morningside Elementary School) and the late 20th century (Benjamin D. Foulis Academy, Morningside Municipal Building) (Figure 2; Plates 1-5). It is anticipated that a 65-foot wide vegetative buffer of mature trees will be retained along the west side of the parcel; therefore, there is no potential for visual impacts and the APE has been confined to the LOD. The design of the project on this site is unknown at this time, but it is anticipated that access to the site will be either from the north or from the east, away from the Morningside Historic District.

Alternative B (Westphalia Road)

As a result of an existing vegetative buffer of mature trees over 75 feet wide on the east, south, and southwest sides of the project area, the APE for historic architectural resources is confined to the LOD. On the west, the APE extends to include the adjacent property at 8705 Westphalia Road (Plates 6-9). Properties to the north and northwest are modern and are excluded from the APE (See Figure 3).

Alternative C (Existing Facility/Southern Avenue)

Alternative C was previously evaluated in May 2009 as part of the *Replacement of the Southern Avenue Bus Garage, Prince George's County, Environmental Assessment.* The APE for that evaluation included the block bound by Southern Avenue, Marlboro Pike, Boones Hill Road, and Quinn Street (WMATA 2009: 3-53). MHT reviewed the report and concurred with WMATA's findings that no historic properties would be affected by the undertaking (Personal Communication, Tim Tamburrino to Vanessa Zeoli November 12, 2010). Since the project area has already been evaluated and the project scope remains the same, a new APE was not established (Plate 10).

Previously-Unidentified Structures 50 years old or older

In order to identify whether any historic architectural resources over 50 years of age were present in the project area, an architectural historian conducted a vehicular and pedestrian survey of the project vicinity. The site visit was supplemented by a review of historic aerial photographs. Below are the findings for each of the alternatives.

Alternative A (Rena Road)

There is no previously-unidentified historic architectural resource over 50 years of age in the APE.

Alternative B (Westphalia Road)

One building, the late 20th century shop building, is located within the LOD/APE. One building over 50 years of age is located to the immediate west of the LOD, and within the western limit of the APE. The dwelling at 8705 Westphalia Road is a 1½-story bungalow constructed circa 1940 (Plate 9).

Alternative C (Existing Facility/Southern Avenue)

All the historic architectural resources within the APE were previously identified and evaluated as part of the *Replacement of the Southern Avenue Bus Garage*, *Prince George's County*, *Environmental Assessment* and determined to be ineligible for listing in the National Register by MHT (WMATA 2009).

Preliminary Determination of Effect

Alternative A (Rena Road)

As no potentially eligible resources exist within the current LOD or APE, no direct effects to historic properties are anticipated at the Rena Road location. Any potential indirect (visual) effects to the Morningside Historic District will be avoided by maintaining an approximately 65-foot wide vegetative buffer of mature trees between the district and any new construction. Recommendation: No effect on historic structures.

A field view identified apparently undisturbed landforms (e.g. upland terraces, stream confluences) and physical characteristics (low slope, well-drained soils, etc.) at this location typically associated with positive prehistoric archaeological site potential. Historic map and aerial photograph research identified no historic structures at this location and historic archaeological site potential is considered to be low. Recommendation: No known sites within APE, moderate potential for prehistoric sites, low potential for historic archaeological sites.

Alternative B (Westphalia Road)

As no potentially eligible resources exist within the current LOD, no direct effects to historic properties are anticipated at the Westphalia Road location. Construction at this location may present indirect impacts to a single potentially eligible resource within the APE, the dwelling at 8705 Westphalia Road (ca. 1940). Recommendation: No effect on historic structures.

A field view of the Westphalia Road location identified extensive ground disturbance in the northern half of the APE indicating low potential for intact archaeological resources. Conversely, in the south, relatively intact well drained upland areas were identified overlooking Cabin Creek indicating some potential for intact prehistoric archaeological resources. Historic map and aerial photograph research identified no historic structures at this location and historic archaeological site potential is considered to be low. Recommendation: No known sites within APE, low potential in northern sector, low to moderate potential in Cabin Creek area, low potential for historic archaeological sites.

Alternative C (Existing Facility/Southern Avenue)

All the historic architectural resources within the APE were previously identified and evaluated as part of the *Replacement of the Southern Avenue Bus Garage, Prince George's County, Environmental Assessment* and determined to be ineligible for listing in the National Register by MHT (WMATA 2009). Recommendation: No effect on historic structures.

An evaluation of topographic mapping and previous geotechnical borings provided in the WMATA (2009) report concluded that the APE has low a potential for prehistoric archaeological resources and did not warrant a field investigation. As the APE has not changed since WMATA's 2009 survey, there appears to be little potential for archaeological resources to be present and no further archaeological information is included in this initiation package. Recommendation: No known sites within APE, low potential for archaeological resources.

Sources

Darsie, Julie

2000 "Morningside National Register Nomination, January 2000. KCI Technologies, Inc., Hunt Valley, Maryland.

United States Geological Survey (USGS)

1982 Anacostia, MD, 7.5-minute quadrangle map. United States Geological Survey, Reston, Virginia.

1993 Upper Marlboro, MD, 7.5-minute quadrangle map. United States Geological Survey, Reston, Virginia.

Historic Aerials website:

http://www.historicaerials.com accessed 20 December 2010.

WMATA

2009 Replacement of the Southern Avenue Bus Garage, Prince George's County, Environmental Assessment, On file at the Maryland Historical Trust, Crownsville, MD.

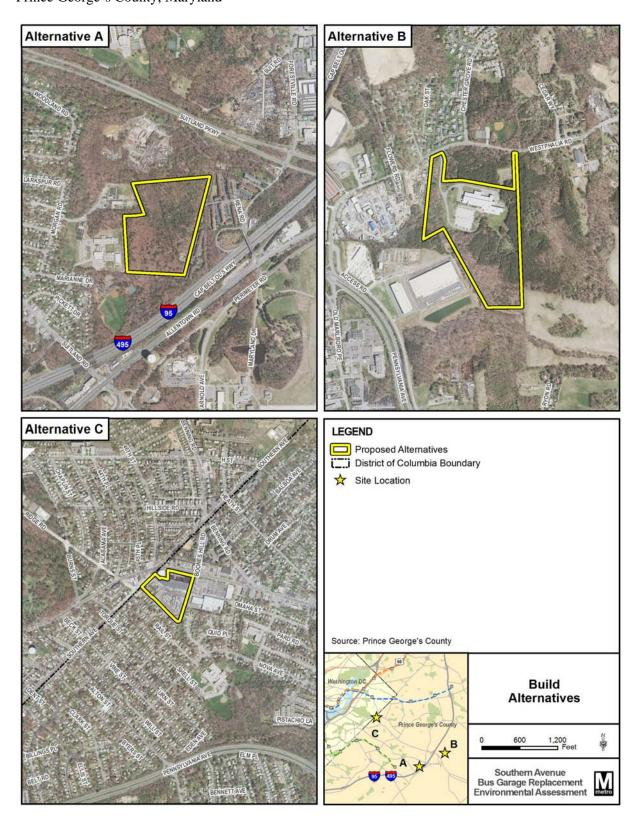


Figure 1: Southern Avenue Bus Garage Replacement Alternatives

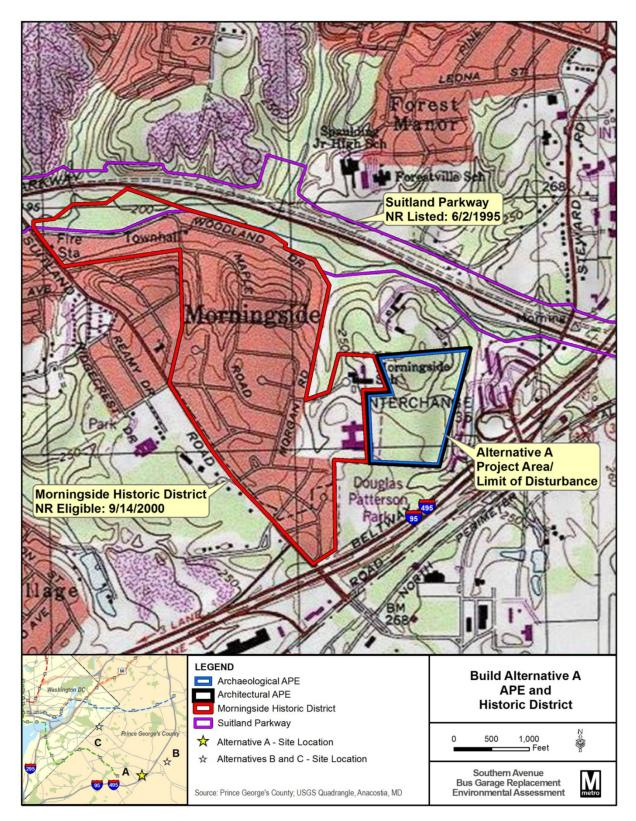


Figure 2: Alternative A, USGS Quadrangle, Anacostia, MD 1982. Map Courtesy of MHT/GIS

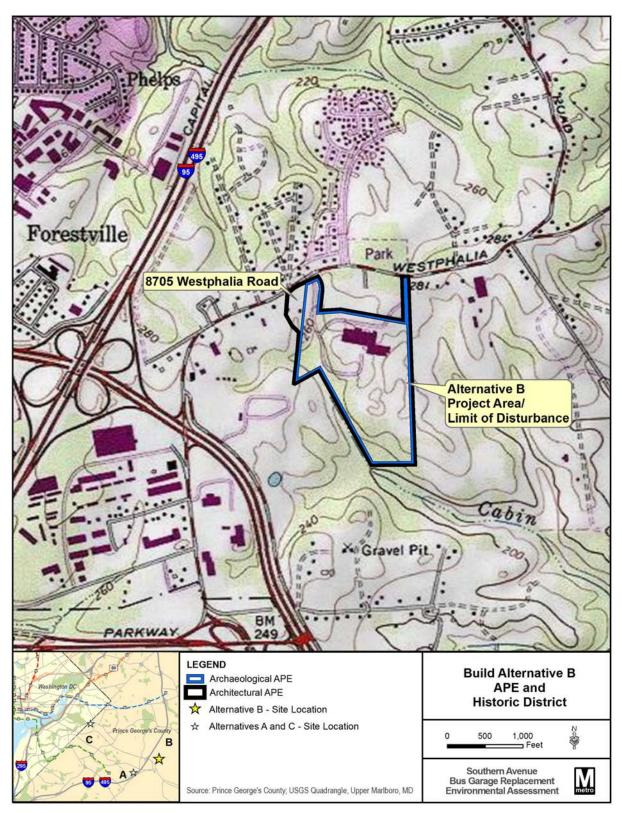


Figure 3: Alternative B (Westphalia Road), USGS Quadrangle, Upper Marlboro, MD 1993. Map Courtesy of MHT/GIS

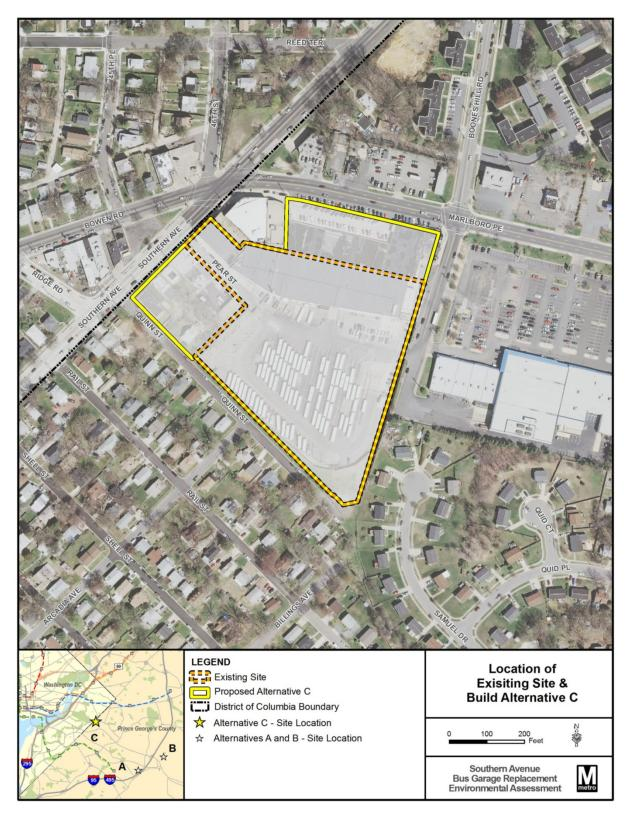


Figure 4: Existing Southern Avenue Bus Garage and Alternative C, the proposed expansion and rebuilding of the existing facilities.



Plate 1: Alternative A project site, view north showing Morningside district on the west and late-twentieth century apartment complex on east, both outside the architectural APE (USGS Aerial Photograph, Bing Maps 2010).



Plate 2: Alternative A, Morningside Elementary School, built 1955 (USGS Aerial Photograph, Bing Maps 2010).



Plate 3: Alternative A, Benjamin D. Foulis Academy, circa 1970 (USGS Aerial Photograph, Bing Maps 2010).



Plate 4: Alternative A, Morningside Municipal Building, built 1978 (USGS Aerial Photograph, Bing Maps 2010).



Plate 5: Alternative A, Late-twentieth century apartment complex located east of project area (USGS Aerial Photograph, Bing Maps 2010).

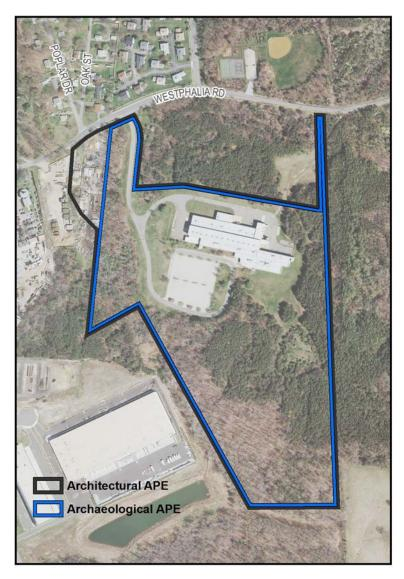


Plate 6: Alternative B project site, view north showing project site, 8705 Westphalia Road on the west, and late-twentieth century dwellings on the north (USGS Aerial Photograph, Bing Maps 2010).



Plate 7: Alternative B, showing detail of project area, 8705 Westphalia Road (west), and dwellings on the north (USGS Aerial Photograph, Bing Maps 2010).



Plate 8: Alternative B, project site showing shop constructed in the 1980s



Plate 9: Alternative B, 1½ story bungalow (ca. 1940) at 8705 Westphalia Road, west of project site and within architectural APE



Plate 10: Alternative C

REGION III CONTROL CORRESPONDENCE:

DATE: 5-2-11	DUE DATE: 6-2-11					
CONTROL NUMBER: 11-113						
SENDER Beth Cole						
STATE: C GRANTEE: WMATA	PROJECT #:					
SUBJECT: WMATA Sayley Ave &	Sus Geragi					
Replace mont things Go	orse					
Siden 106 Review	<i>J</i> =					
ASSIGNED TO:						
$^{\square}$ regional administrator $^{\square}$ deputy regional a	DMINISTRATOR					
☐ DIRECTOR OF PPD ☐ REP ☐ COMMUNITY I	PLANNER MD					
□ DIRECTOR OF OPINI □ TPS ENGINEER						
\Box REGIONAL COUNSEL \Box REGIONAL CIVIL RIGHTS OFFICER	ARRA Rep					
☐ ADMINISTRATIVE ASSISTANT ☐ PROJECT MANAGEMEN	NT ASSISTANT					
A A B B B B B B B B B B B B B B B B B B						
COMMENTS:						
	•					
· · · · · · · · · · · · · · · · · · ·						



Maryland Department of Planning Maryland Historical Trust

Martin O'Malley Governor

Anthony G. Brown Lt. Governor Richard Eberhart Hall Secretary

Matthew J. Power
Deputy Secretary

April 26, 2011

Letitia A. Thompson U.S. Department of Transportation Federal Transit Administration 1760 Market Street, Suite 500 Philadelphia, PA 19103-4124

Re:

WMATA Southern Avenue Bus Garage Replacement

Prince George's County, Maryland

Section 106 Review

Dear Ms. Thompson,

Thank you for providing the Maryland Historical Trust (Trust), a division of the Maryland Department of Planning, with information regarding the above-referenced project. We are writing in accordance with Section 106 of the National Historic Preservation Act of 1966, as amended, and the Maryland Historical Trust Act of 1985, as amended.

As noted in your correspondence, the purpose of the project is to construct a new bus operation and maintenance facility in Prince George's County, Maryland. The three alternatives are under consideration include: 1) Constructing a new facility on Rena Road (Alternative A); 2) Constructing a new facility on Westphalia Road (Alternative B); and 3) Replacing the existing facility at its current location on Southern Avenue (Alternative C). Based on our review of the submitted information, we offer the following initial comments and request additional information in order to conclude our review of the undertaking.

Alternative A: We concur that there are no historic architectural resources located within the APE for Alternative A. Therefore, this alternative will have no effect in historic structures.

For archeology, we agree that the project area has a high potential for containing prehistoric archeological resources that have not yet been identified, based on the area's environmental setting. Thus, we believe that a Phase I archeological survey of the proposed project area is warranted in order to identify and evaluate any archeological resources that may be impacted by the project. The survey should be performed by a qualified professional archeologist, and conducted in accordance with the *Standards and Guidelines for Archeological Investigations in Maryland* (Shaffer and Cole 1994). A copy of the draft survey report should be submitted to the Trust for review. Based upon the survey results, we will be able to determine whether or not the project will affect significant archeological resources and make appropriate recommendations regarding measures to avoid, reduce, or mitigate any effects. To obtain a copy of the Trust's consultants' directory and archeology guidelines, please visit our website at www.marylandhistoricaltrust.net. We will be happy to provide further guidance and assistance regarding the archeological survey, if desired.

Alternative B: Your correspondence notes that Alternative B contains a "potentially eligible resource within the APE." However, no investigations were conducted to determine if this property located at 8705 Westphalia Road is eligible for listing in the National Register. Since this building appears to retain marginal material integrity, please prepare a Short Form DOE to evaluate the property's National Register eligibility. The survey documentation must be prepared in accordance with the Trust's Standards and Guidelines for Architectural and Historical Investigations in Maryland by a qualified cultural resource professional. Please refer to the Trust's General Guidelines for Compliance-Generated Determinations of Eligibility (DOE) for additional guidance. These guidelines, along with electronic database forms, can be

Letitia A. Thompson WMATA Southern Avenue Bus Garage Replacement April 26, 2011 Page 2 of 2

accessed at the Trust's website at http://mht.maryland.gov. Once the National Register eligibility of 8705 Westphalia Road has been officially assessed, the Trust will be able to comment on the effects of Alternative B.

For archeology, we concur that the Alternative B project area has a low potential for containing National Register eligible archeological resources, given prior disturbances from gravel mining actions. Thus, we believe that archeological investigations are not warranted for this alternative.

Alternative C: The Trust previously reviewed and commented on the proposed replacement of the Southern Avenue Bus Garage at its current location (Alternative C). In June 2009, the Trust determined that Alternative C would have no effect on historic properties. This determination remains valid. Archeological investigations are not warranted for Alternative C. In our 2009 response we requested an electronic copy of the Determination of Eligibility (DOE) Database containing the survey documentation prepared as part of the National Register evaluation of the historic built environment. The submittal of this database is required to comply with our Standards and Guidelines. The Trust needs this information in order to accession the survey documentation into our archives. To date, the Trust has not received this database. Please forward a copy to our office at your earliest convenience.

We look forward to working with your agency to successfully complete the preservation requirements for the proposed undertaking. If you have questions or require any assistance, please contact Tim Tamburrino (for the historic built environment) at ttamburrino@mdp.state.md.us \ 410-514-7637 or me (for archeology) at bcole@mdp.state.md.us \ 410-514-7631. Thank you for providing us this opportunity to comment.

Sincerely,

Beth Cole

Administrator, Project Review & Compliance

to Cole

EJC/TJT 201101488



May 23, 2011

Ms. Elizabeth Cole Maryland Historical Trust Office of Preservation Services 100 Community Place Crownsville, Maryland 21032-2023

Re:

Southern Avenue Bus Garage Replacement

Prince George's County, Maryland

Phase I Archaeological Survey, Rena Road Site (Alternative A)

Dear Ms. Cole,

WMATA, in cooperation with the Federal Transit Administration (FTA), is preparing to undertake a Federal grant project to construct a new bus operations and maintenance facility in Prince George's County, Maryland. As part of this project's evaluation, FTA submitted project information to the Maryland Historical Trust (MHT) in a letter dated April 14, 2011. In the April 26th response, MHT concurred that a Phase I Archaeological Survey was warranted for the potential Rena Road location (indentified as Alternative A).

In response, WMATA is submitting a report entitled "A Phase I Archaeological Survey of the Andrews Federal Campus Property, Prince George's County, Maryland, Preliminary Plan #4-10012", dated May 2011, and prepared by Applied Archaeology and History Associates, Inc. (Tyler and Ward 2011). The report presents the results of a Phase I Archaeological survey of the entire 71-acre proposed industrial park known as the Andrews Federal Campus Property located south of the Suitland Parkway and west of the intersection of Forestville Road and Suitland Parkway. The proposed 36-acre parcel that comprises Alternative A falls completely within the 71-acre study area documented in that report. A map that shows the relationship of the planned industrial park and the potential WMATA bus garage facility (Alternative A) and the referenced Phase I Archaeological survey is also enclosed.

The Phase I Archaeological Survey excavated 581 shovel test pits (STPs) across the 71-acres but did not identify any archaeological sites or resources. This thorough testing included the 36-acre parcel identified as Alternative A. That report concluded that, due to the negative findings, no further archaeological investigation is necessary. WMATA requests MHT's concurrence with this finding, and that no additional investigation of Alternative A is required.

Washington Metropolitan Area Transit Authority

600 Fifth Street, NW Washington, D.C. 20001 202/962-1234

Sincerely,

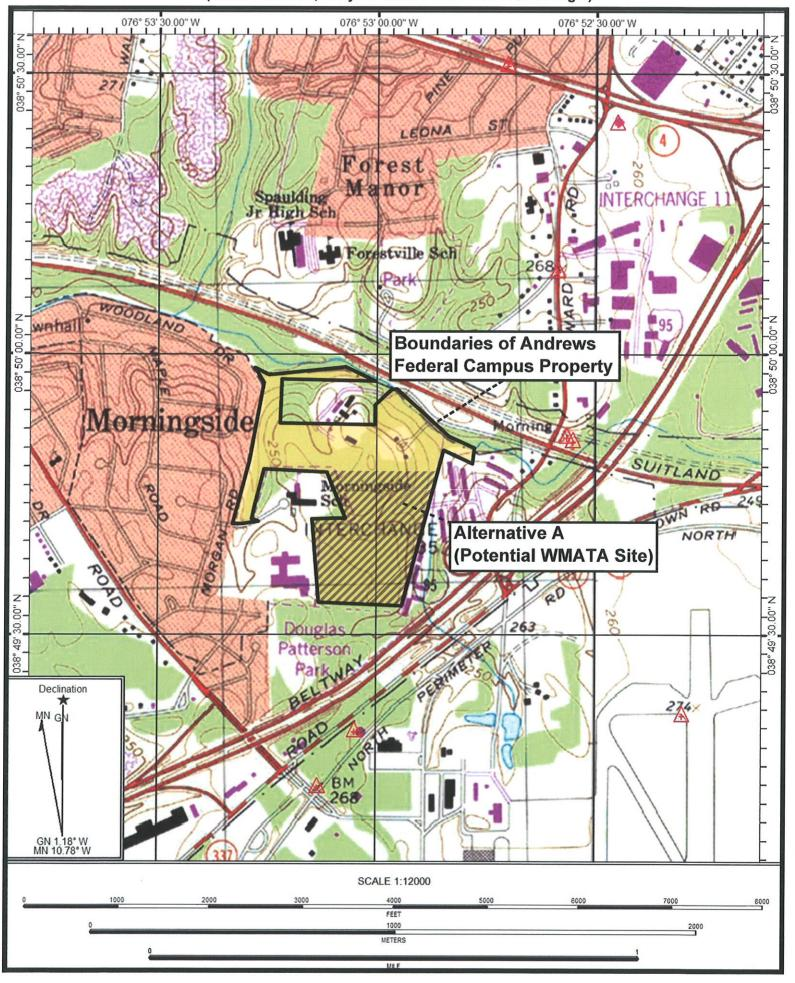
Jim Ashe

Manager, Environmental Planning and Compliance

ENCLOSURES:

- Relationship of Alternative A to Andrews Federal Campus Property Map (Shown on 1982 Anacostia, MD USGS Quadrangle)
 Phase I Archaeological Survey of the Andrews Federal Campus Property, Prince George's County, Maryland, Preliminary Plan #4-10012, May 2011.

Relationship of Alternative A to Andrews Federal Campus Property (1982 Anacostia, Maryland USGS 7.5-Minute Quadrangle)





May 18, 2011

Ms. Melissa Barlow Washington Metropolitan Office Federal Transit Administration 1990 K Street NW, Suite 500 Washington, DC 20026

Re:

Southern Avenue Bus Garage Replacement

Determination of Eligibility - 8705 Westphalia Road, Upper Marlboro, MD

Dear Ms. Barlow,

Enclosed with this letter is a Determination of Eligibility (DOE) short form for the property located at 8705 Westphalia Road, Upper Marlboro, MD, as requested by the Maryland Department of Planning, Maryland Historical Trust (MHT letter dated April 26, 2011 to FTA).

Please contact me at (202) 962-1745 if you have any questions.

Sincerely,

Jim Ashe

Environmental Coordinator

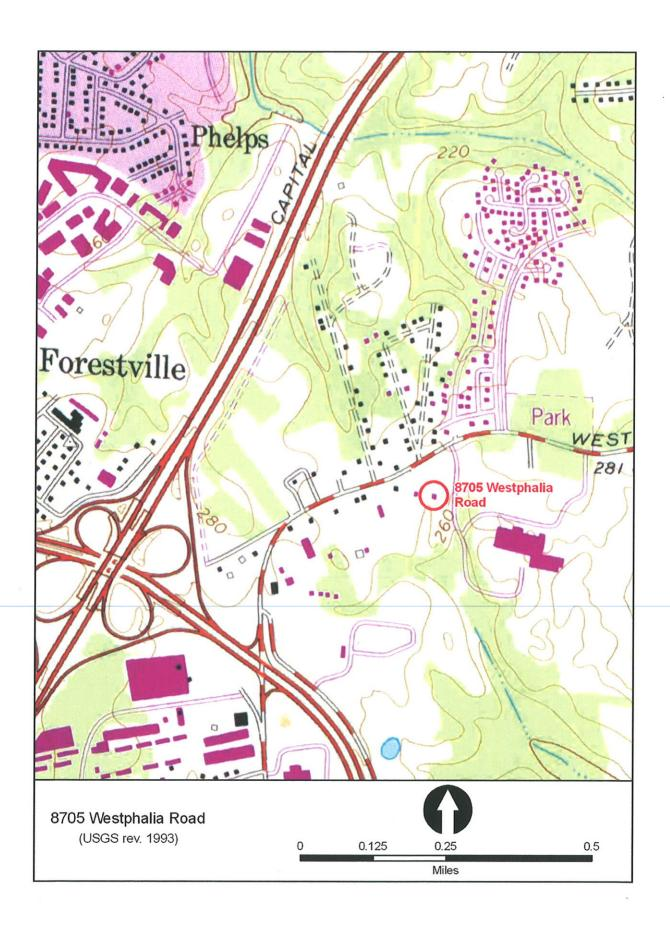
Enclosures

Washington Metropolitan Area Transit Authority

600 Fifth Street, NW Washington, D.C. 20001 202/962-1234

MARYLAND HISTORICAL TRUST SHORT FORM FOR INELIGIBLE PROPERTIES

Property Name: W P Donaldson & Son Inc	
Address: 8705 Westphalia Road	
City: Upper Marlboro Zip Code: 20774	County: Prince Georges
USGS Quadrangle(s): Upper Marlboro	
Tax Map Parcel Number(s): 0102 Tax	Map Number:0090-00C1
Project: Southern Avenue Bus Garage Replacement Agency	: Washington Metropolitan Area Transit Auth
Agency Prepared By: AECOM	
Preparer's Name: Alan Tabachnick	Date Prepared: 5/13/2011
Preparer's Eligibility Recommendation: X Eligibility not recommended	
Complete if the property is a non-contributing resource to a NR district/p Name of the District/Property:	roperty:
Inventory Number: Eligible: yes	Listed: yes
This property consists of a single one story frame dwelling with a hipped roof and wide and two rooms deep, and is 840 sq feet in size. The residence has a front hipp columns. There is a modern wooden balustrade enclosing the front porch. The fro paired, modern, one over one double hung replacement windows. The side facades one over one, double hung. The roof is clad in composition shingles. There is a hi façade, clad in vinyl siding. The building appears to rest on a concrete block found. This building was built in 1941, one of a number of houses from this era constructe the past 50 years, this location has shifted from residential to industrial uses. Curre & Son, Inc. and serves as the company office. The company is a concrete and aspis surrounded by large modern storage sheds, truck storage, and raw material storage. This building does not appear to meet National Register Criterion A as it does not history. It is a 20th century residence converted into an office facility. The building Criterion B as it is not associated with a significant individual. It does not meet Nat possess architectural significance. It is an altered example of a bungalow, with wire enclosed and reclad. Finally, no information has been obtained to suggest that this for its information potential. No archaeological testing was undertaken on this professional contents.	ped roof porch supported by modern wooden intelevation has a central door flanked by a have three symmetrically placed windows, all pped roof modern dormer attached to the main dation. End on the south side of Westphalia Road. Over ently, this building is owned by W.P. Donaldson halt contracting firm. The property is now at the front and rear of the parcel. Contribute to any significant patterns in American and does not appear to meet National Register citonal Register Criterion C as it is does not adows replaced, a porch added, and the dormer resource would be significant under Criterion D
MARYLAND HISTORICAL TRUST REVIEW Eligibility recommended Eligibility not recommended MHT Comments:	Doda
Reviewer, Office of Preservation Services	Date
Reviewer, National Register Program	Date




PHOTOGRAPHS

8705 WESTPHALIA ROAD, UPPER MARLBORO, PRINCE GEORGE'S COUNTY, MARYLAND



Photograph 1: View of 8705 Westphalia Road, looking south at main elevation. Note modern porch and balustrade, as well as heavily altered dormer. The residence has been converted into offices for the business in this location.



Photograph 2: View of 8705 Westphalia Road, looking southeast from Westphalia Road. Note the modern large metal equipment storage building on the right side of the image. Note also the construction equipment in the foreground.

REGION III CONTROL CORRESPONDENCE:

DATE:
STATE: GRANTEE: Myland Historica (Must project #:
SUBJECT: Whata Suthern Ave Bus Gerage Replycement
ASSIGNED TO:
$^{\square}$ regional administrator $^{\square}$ deputy regional administrator $_{\square}$
☐ DIRECTOR OF PPD ☐ REP ☐ COMMUNITY PLANNER
□ DIRECTOR OF OPM □ TPS ENGINEER
☐ REGIONAL COUNSEL ☐ REGIONAL CIVIL RIGHTS OFFICER ☐ ARRA Rep
☐ ADMINISTRATIVE ASSISTANT ☐ PROJECT MANAGEMENT ASSISTANT
·
COMMENTS:



Maryland Department of Planning Maryland Historical Trust

Martin O'Malley Governor

Anthony G. Brown Lt. Governor Richard Eberhart Hall Secretary

Matthew J. Power
Deputy Secretary

July 6, 2011

Mr. Jim Ashe Manager, Environmental Planning and Compliance WMATA 600 Fifth St. Washington, D.C. 20001

Re:

WMATA Southern Avenue Bus Garage Replacement

Prince George's County, Maryland

Section 106 Review - FTA

Dear Mr. Ashe:

Thank you for your recent letters which provided the Maryland Historical Trust (Trust), Maryland's State Historic Preservation Office, with additional information regarding the above-referenced project. WMATA's submittals include the results of Phase I archeological survey conducted of the proposed Rena Road/Alternative A site as well as a Determination of Eligibility (DOE) Form prepared for the building at 8705 Westphalia Road within the proposed Alternative B site. We are writing in accordance with Section 106 of the National Historic Preservation Act of 1966, as amended, to offer our comments as part of ongoing Section 106 consultation for this undertaking.

Archaeological Survey of the Andrews Federal Campus property, Prince George's County, Maryland, Preliminary Plan #4-10012 (Tyler and Ward 2011). The report presents detailed documentation on the goals, methods, results, and recommendations of Phase I archeological survey conducted of the 71 acre Andrews Federal Campus property, which includes WMATA's proposed Rena Road/Alternative A site location. The report was produced to fulfill the requirements of the Prince George's County Planning Board and meets the Trust's Standards and Guidelines for Archeological Investigations in Maryland (Shaffer and Cole 1994). The survey did not identify any archeological resources on the property, including WMATA's Alternative A location. Thus, we agree that further archeological investigations are not warranted for the Alternative A site.

Historic Built Environment: Trust staff reviewed the DOE form prepared for the building located at 8705 Westphalia Road within the Area of Potential Effects (APE) for Alternative B. We concur that the property is not eligible for listing in the National Register of Historic Places. Therefore, there are no historic standing structures within the APE for Alternative B.

Assessment of Effects: Based on the results of the current investigations, as well as the findings from our previous reviews in June 2009 and April 2011, the three proposed alternatives (Alternatives A, B and C) will have no effect on historic properties, including archeological resources.

Information Required to Conclude Consultation: In order to comply with the Trust's Guidelines and Resources for Compliance-Generated Determinations of Eligibility), we must receive electronic copies of the DOE Databases containing the inventory forms prepared by WMATA's consultants. We previously requested this information in our June 2009 and April 2011 letters. We are unable to accession the DOE forms into our inventory without the electronic databases. We must receive databases containing DOE forms for the following resources:

Jim Ashe WMATA Southern Avenue Bus Garage Replacement July 6, 2011 Page 2 of 2

- 8705 Westphalia Road
- WMATA Southern Avenue Annex, 4421 Southern Avenue
- Free Gospel Deliverance Temple, 4429 Southern Avenue
- Green Hill Plaza, 4703 Marlboro Pike
- 4270 Pear Street
- 4415 Southern Avenue
- 4405 Southern Avenue
- 4403 Southern Avenue
- White Corner Restaurant, 4401 Southern Avenue
- 4208 Quinn Street

Beth Cole

If you have questions or require any assistance, please contact Tim Tamburrino (for the historic built environment) at ttamburrino@mdp.state.md.us \ 410-514-7637 or me (for archeology) at bcole@mdp.state.md.us \ 410-514-7631. Thank you for providing us this opportunity to comment.

Sincerely,

Beth Cole

Administrator, Project Review & Compliance

EJC/TJT

201102116/201102169

cc: Letitia A. Thompson (FTA)



AECOM 2101 Wilson Boulevard 8th Floor Arlington, VA 22201 www.aecom.com 703 340 3100 tel 703 340 3101 fax

September 21, 2012

Ms. Beth Cole Maryland Department of Planning Maryland Historical Trust 100 Community Place Crownsville, MD 21032-2023

Re: WMATA Southern Avenue Bus Garage Replacement

Prince George's County, Maryland Section 106 Review - DOE Short Forms

Dear Ms. Cole:

On behalf of the Washington Metropolitan Area Transit Authority (WMATA), and per your request in a letter dated July 6, 2011, we are forwarding the databases containing the Determination of Eligibility (DOE) Short Forms for the following ten resources:

- 8705 Westphalia Road
- WMATA Southern Avenue Annex, 4421 Southern Avenue
- Free Gospel Deliverance Temple, 4429 Southern Avenue
- Green Hill Plaza, 4703 Marlboro Pike
- 4270 Pear Street
- 4415 Southern Avenue
- 4405 Southern Avenue
- 4403 Southern Avenue
- White Corner Restaurant, 4401 Southern Avenue
- 4208 Quinn Street

Following email correspondence with Tim Tamburrino on April 2, 2012, it was determined that no photographs or maps were required for this submission.

Your receipt and approval of this outstanding item will conclude the Section 106 consultation with the Maryland Historic Trust for this project. Please feel free to contact me with any questions or comments.

Sincerely,

Susan Anderson, AICP AECOM Transportation

cc: Jim Ashe, WMATA Dan Koenig, FTA



April 5, 2011

Maryland Department of the Environment Wetlands and Waterways Program Deputy Program Administrator Attn: Mr. Elder A. Ghigiarelli 1800 Washington Boulevard Baltimore, Maryland 21230

SUBJECT:

FEDERAL COASTAL ZONE CONSISTENCY DETERMINATION FOR CONSTRUCTION OF A NEW BUS OPERATIONS AND MAINTENANCE

FACILITY, WASHINGTON METROPOLITAN AREA TRANSIT AUTHORITY, PRINCE GEORGE'S COUNTY, MARYLAND

Dear Mr. Ghigiarelli,

This Federal Coastal Zone Management Program Consistency Determination request is submitted pursuant to Section 307(c)(1) of the Coastal Zone Management Act, 16 U.S.C. § 1456, as amended, and Title 15 Code of Federal Regulations Part 930, sub-part C.

The Washington Metropolitan Area Transit Authority (WMATA) is proposing to construct a new bus operations and maintenance facility in Prince George's County, Maryland. The purpose of the proposed action is to replace the existing Southern Avenue Bus Garage. The replacement of the Southern Avenue Bus Garage will enable the continuation and improvement of bus service to communities throughout the District of Columbia and the southern portion of Prince George's County, Maryland, by accommodating modern Metrobuses and providing for recent and future increases in system capacity. This action would further the vision and existing plans adopted by WMATA by supporting Metrobus ridership growth and network expansion.

Project Description

WMATA is considering three alternatives, two new facility sites and a rebuild-in-place option, for this proposed action. A preferred site has not been chosen.

Alternative A would be built on a 36-acre parcel, just south of Suitland Parkway and west of its intersection with Forestville Road in District Heights, Prince George's County, Maryland (see Figure 1). The facility would include 21.7 acres of impervious surface and include the following elements: (1) a bus parking lot, (2) a staff parking lot, and (3) a 118,000-square foot maintenance and operations facility building.

Alternative B would be built at a 52.5-acre vacant industrial site just south of Westphalia Road and east of its intersection with Pennsylvania Avenue in Upper Marlboro, Prince George's County, Maryland (see Figure 2). The facility would include 18.9 acres of impervious surface and include the following elements: (1) a bus parking lot, (2) a staff parking lot, and (3) a 157,000-square foot maintenance and operations facility building.

Alternative C would involve modifying and expanding the existing facility at its present location from approximately 6 acres to 8.2 acres. The site is located just south of the

Washington Metropolitan Area Transit Authority

600 Fifth Street, NW Washington, D.C. 20001 202/962-1234 intersection of Southern Avenue and Marlboro Pike in Prince George's County, Maryland (see Figure 3). The facility would include the following elements: (1) a parking structure for buses and staff, (2) a 59,000-square foot maintenance facility building, and (3) a 34,000-square-foot commercial retail and operations facility building.

Impacts to Coastal Zone Resources

As discussed below, implementation of any of the alternatives is not anticipated to result in any impact to coastal zone resources.

Critical Area Program

All three alternatives are located within Prince George's County, a designated Coastal Zone county; however, no alternative involves conducting work within the Chesapeake Bay Critical Area and related buffers. Therefore, direct impact to the Chesapeake Bay Critical Area is not anticipated.

Other Impacts

a) Land Use

All alternatives involve a change to the existing land use. Alternative A would change the site from an undeveloped, treed lot to a built, developed property. Alternative B is a developed parcel, but the proposed facility would expand parking into areas that are currently undeveloped. Alternative C involves redeveloping several developed properties into an expanded facility and would result in some changes to landscaped areas.

b) Floodplains

None of the alternatives would involve constructing facilities in a floodplain. Review of Flood Insurance Rate Maps (FIRMs) 245208 0040C and 245208 0060C shows that the sites of Alternatives B and C are outside the 100-year floodplain. Review of FIRM 245208 0060C shows that the site of Alternative A contains 607 square feet of floodplain. However, a site specific floodplain study (FPS) by Prince George's County Government, Department of Environmental Resources (FPS-200904) for the Alternative A site determined that the site is completely outside the 100-year floodplain.

c) Water Quality

Potential indirect impacts to water quality could occur due to erosion during construction operations. However, these impacts would be minimized through the implementation of standard best management practices. In the long term, implementation of any of the three alternatives would result in an increase in impervious surface, with the greatest increase under Alternative A and the smallest increase under Alternative C. An increase in impervious surface would lead to a

substantial increase in both the volume and peak discharge of stormwater generated by the sites.

Specific stormwater management features would be developed as the design process moves forward and incorporated into a stormwater management plan to be review and approved by the Maryland Department of the Environment (MDE). Maryland requires the preparation of such a plan for all projects that disturb more than 5,000 square feet of land. Stormwater management plans must be consistent with the 2000 Maryland Stormwater Design Manual and the Stormwater Management Guidelines for State and Federal Projects issued by MDE in April 2010. Preparation and implementation of an approved stormwater management plan would ensure that long-term stormwater impacts are minimized to the maximum extent practicable.

As with any transportation facility, spills or leaks involving petroleum or chemicals could release pollutants into the environment. Precautions would be taken to avoid spills and leaks and, if they do occur, to contain them.

d) Threatened and Endangered Species

One federally-listed species has been documented at sites in Prince George's County: the sensitive joint-vetch (*Aeschynomene virginica*), a threatened species. However, none of the sites considered contains the type of wet habitat favored by this plant. In response to a Section 7 consultation letter, dated February 1, 2011, the USFWS service found that "Except for occasional transient individuals, no federally proposed or listed endangered or threatened species are known to exist within the project impact area" (See attachment). Therefore, the proposed action is not expected to affect threatened or endangered species.

e) Wetlands and Waters of the U.S.

Wetlands have been delineated for the Alternatives A and B sites. The Alternative C site is contains no wetlands. The Alternative B site has non-tidal wetlands within its boundary. Three palustrine non-tidal wetlands, totaling 64,258 square feet (1.48 acres), are located within the boundary of the Alternative B site. No construction would take place within these wetland areas or immediately adjacent to them. During construction activities, precautions would be taken to avoid disturbing the wetland area (for instance, by not storing equipment or parking vehicles in them). Therefore, no impact to these wetlands is anticipated.

Additionally, approximately 1,506 linear feet of Waters of the U.S., in the form of freshwater streams, are located on the Alternative B site. Under current concept plans, approximately 127 linear feet of Waters of the U.S. and associated buffers, could be impacted by the implementation of Alternative B by the construction of the new bus parking spaces. However, as plans are developed further, the project footprint could be redesigned to avoid all impacts to Waters of the U.S., including

wetlands and, therefore, no impacts are anticipated. If impacts cannot be avoided, then those impacts would need to be mitigated through compliance with Sections 404 and 401 of the Clean Water Act. All unavoidable impacts would require filing a Joint Federal/State Application for the Alteration of any Floodplain, Waterway, Tidal or Nontidal Wetlands, to be approved by the Maryland Department of Environment. Measures to avoid, minimize, and mitigate the expected impacts would be developed as part of the permitting process. Confirmation of this status is pending review with the USACE and MDE. No streams exist on the sites of Alternative A and C.

f) Forest and Vegetative Cover

Of the three alternative sites, only those of Alternatives A and B have significant forest cover. The Alternative A site has 36 acres of existing forest, of which 24 acres would be cleared during the development process. The Alternative B site has 26.6 acres of existing forest, of which 6.4 acres would be cleared during the development process. All sites are subject to the provisions of the Maryland Forest Conservation Act. Consistent with the Act's requirements, a Forest Conservation Plan would be developed. This plan would account for all clearing of forested land and define the applicable requirements for reforestation, either on or offsite, to mitigate the impact from clearing.

Pursuant to 15 CFR 930.41, the Maryland Department of the Environmental – Wetland & Waterways Program has 60 days from receipt of this letter to concur with, or object to this Federal Consistency Determination, or to request an extension in writing under 15 CFR 930.41 (b). Concurrence will be assumed if no response is received after 60 days from receipt of this letter.

The state's response should be sent to:

James A. Ashe, PE, CPG
Manager, Environmental Planning and Compliance
Office of Chief Engineer, Infrastructure
Transit Infrastructure and Engineering Services
Washington Metropolitan Area Transit Authority
600 5th Street, NW
Washington, DC 20001

Mr. Elder A. Ghigiarelli Page 5

WMATA is preparing an Environmental Assessment (EA) for the proposed action in compliance with the National Environmental Policy Act (NEPA). The lead federal agency is the Federal Transit Administration. When complete, the EA will be submitted to your office for comments.

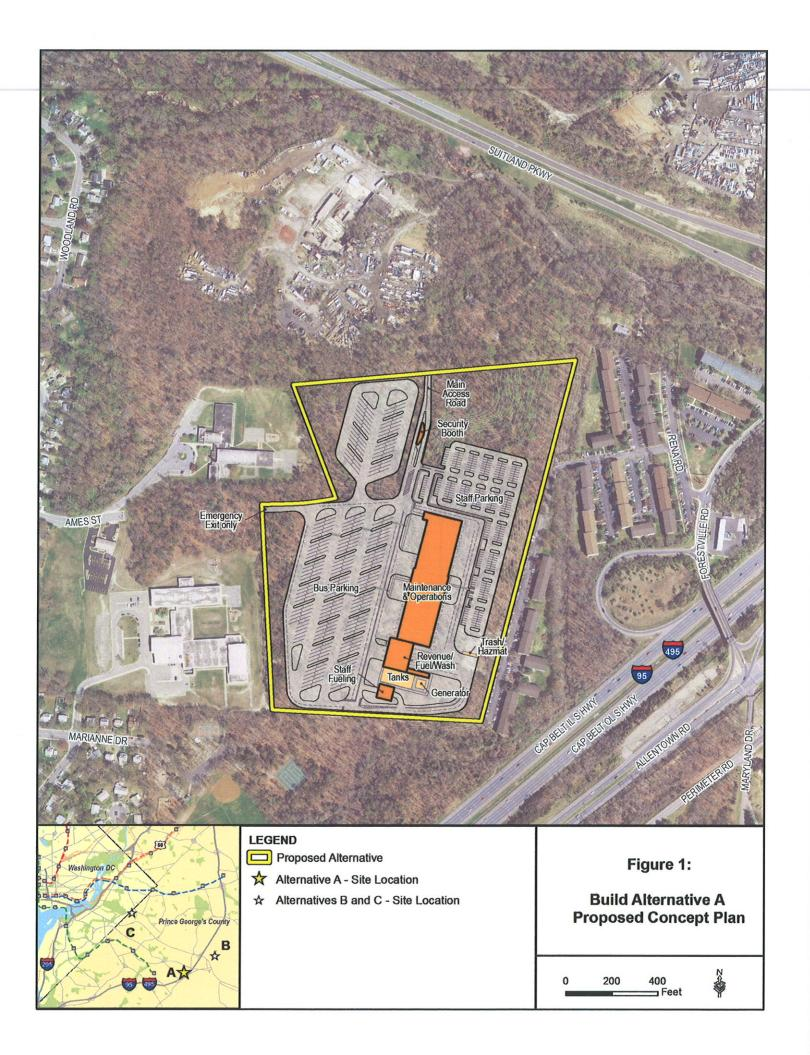
If you have questions please feel free to contact me at (202) 962-1745.

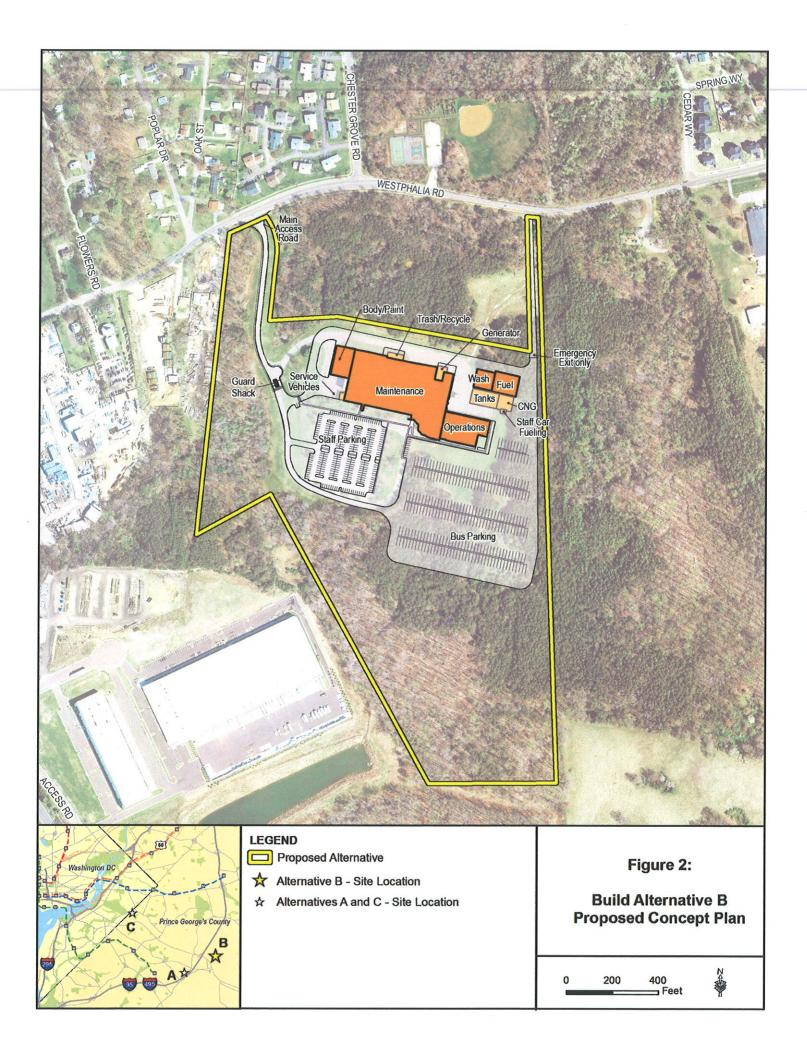
Sincerely,

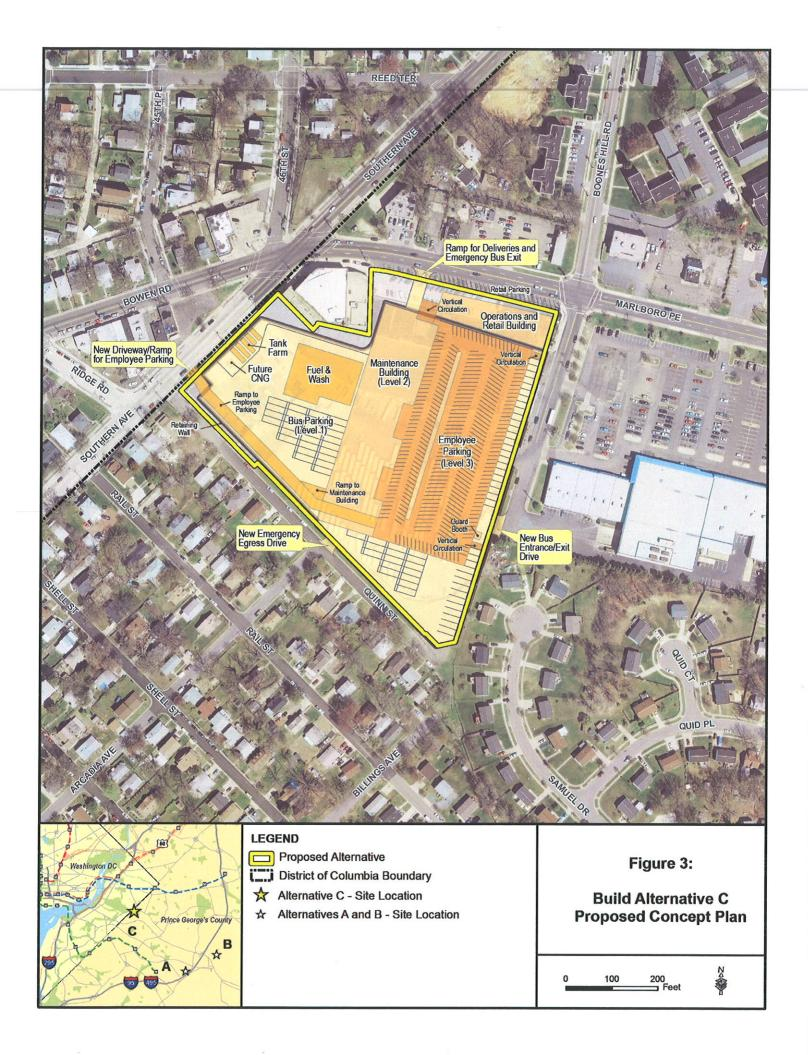
James A. Ashe, PE, CPG Manager, Environmental Planning and Compliance Washington Metropolitan Area Transit Authority

Enclosures:

- 1. Figure 1: Build Alternative A Proposed Concept Plan
- 2. Figure 2: Build Alternative B Proposed Concept Plan
- 3. Figure 3: Build Alternative C Proposed Concept Plan
- 4. USFWS Section 7 consultation letter









United States Department of the Interior



FISH AND WILDLIFE SERVICE

Chesapeake Bay Field Office 177 Admiral Cochrane Drive Annapolis, Maryland 21401 http://www.fws.gov/chesapeakebay

February 1, 2011

United States Department of Transportation Federal Transit Administration 1760 Market Street Suite 500 Philadelphia, PA 19103-4124

RE: WMATA Project Review Request, Southern Avenue Bus Garage Replacement Environmental Assessment

Dear Letitia A. Thompson:

This responds to your letter, received, December 28, 2010, requesting information on the presence of species which are federally listed or proposed for listing as endangered or threatened within the vicinity of the above reference project area. We have reviewed the information you enclosed and are providing comments in accordance with section 7 of the Endangered Species Act (87 Stat. 884, as amended; 16 U.S.C. 1531 et seq.).

Except for occasional transient individuals, no federally proposed or listed endangered or threatened species are known to exist within the project impact area. Therefore, no Biological Assessment or further section 7 Consultation with the U.S. Fish and Wildlife Service is required. Should project plans change, or if additional information on the distribution of listed or proposed species becomes available, this determination may be reconsidered.

This response relates only to federally protected threatened or endangered species under our jurisdiction. For information on the presence of other rare species, you should contact Lori Byrne of the Maryland Wildlife and Heritage Division at (410) 260-8573.

Effective August 8, 2007, under the authority of the Endangered Species Act of 1973, as amended, the U.S. Fish and Wildlife Service (Service) removed (delist) the bald eagle in the lower 48 States of the United States from the Federal List of Endangered and Threatened Wildlife. However, the bald eagle will still be protected by the Bald and Golden Eagle Protection Act, Lacey Act and the Migratory Bird Treaty Act. As a result, starting on August 8, 2007, if your project may cause "disturbance" to the bald eagle, please consult the "National Bald Eagle Management Guidelines" dated May 2007.



If any planned or ongoing activities cannot be conducted in compliance with the National Bald Eagle Management Guidelines (Eagle Management Guidelines), please contact the Chesapeake Bay Ecological Services Field Office at 410-573-4573 for technical assistance. The Eagle Management Guidelines can be found at:

 $\underline{http://www.fws.gov/migratorybirds/issues/BaldEagle/NationalBaldEagleManagementGuidelines.pdf.}$

In the future, if your project can not avoid disturbance to the bald eagle by complying with the Eagle Management Guidelines, you will be able to apply for a permit that authorizes the take of bald and golden eagles under the Bald and Golden Eagle Protection Act, generally where the take to be authorized is associated with otherwise lawful activities. This proposed permit process will not be available until the Service issues a final rule for the issuance of these take permits under the Bald and Golden Eagle Protection Act.

An additional concern of the Service is wetlands protection. Federal and state partners of the Chesapeake Bay Program have adopted an interim goal of no overall net loss of the Basin's remaining wetlands, and the long term goal of increasing the quality and quantity of the Basin's wetlands resource base. Because of this policy and the functions and values wetlands perform, the Service recommends avoiding wetland impacts. All wetlands within the project area should be identified, and if construction in wetlands is proposed, the U.S. Army Corps of Engineers, Baltimore District, should be contacted for permit requirements. They can be reached at (410) 962-3670.

We appreciate the opportunity to provide information relative to fish and wildlife issues, and thank you for your interests in these resources. If you have any questions or need further assistance, please contact Devin Ray at (410) 573-4531.

Sincerely,

Leopoldo Miranda

and Bi

Supervisor



Federal Transit Administration

REGION III Delaware, District of Columbia, Maryland, Pennsylvania, Virginia, West Virginia

1760 Market Street Suite 500 Philadelphia, PA 19103-4124 215-656-7100 215-656-7260 (fax)

December 23, 2010

U.S. Fish and Wildlife Service Region 5 177 Admiral Cochrane Drive Annapolis, Maryland 21401

Re: WMATA Project Review Request, Southern Avenue Bus Garage Replacement **Environmental Assessment**

Dear Sir or Madam,

The Washington Metropolitan Area Transit Authority (WMATA) is preparing an environmental study of a proposed replacement of the Southern Avenue Bus Garage located at the intersection of Southern Avenue and Marlboro Pike in Prince George's County, Maryland. The Federal Transit Administration (FTA) is the lead federal agency for the project and has determined that the appropriate class of action for this project is an Environmental Assessment (EA). The project team is preparing the EA to meet federal requirements under the National Environmental Policy Act of 1969, as amended (NEPA).

The replacement of the Southern Avenue Bus Garage is necessary for the continuation and improvement of bus service to communities throughout the District of Columbia and the southern portion of Prince George's County, MD. The existing facility, built in 1922, houses only standard diesel buses and exceeds its efficient capacity by nearly 25%. A new bus facility would be able to accommodate modern Metrobuses as well as provide for recent and future increases in system capacity. Program requirements for a new bus facility include the following:

- Capacity to accommodate a fleet of up to 250 Metrobuses, including up to 20 articulated buses;
- Parking and storage for Metrobuses;
- •Maintenance and administrative building;
- •Employee parking;
- •Service lane facility where fueling, washing and fare box collections are conducted;
- •CNG fueling facility;
- •Perimeter and other landscaping;
- •Security fencing or other security measures; and
- •Storm water management measures.

Letter to U.S. Fish and Wildlife Service, Region 5
Re: WMATA Project Review Request, Southern Avenue Bus Garage Replacement
Environmental Assessment
Page 2

The EA for the replacement of the Southern Avenue Bus Garage will evaluate a No-Build Alternative in addition to three Build Alternatives. This includes two private sector developer proposals to develop a new bus operations and maintenance facility at two alternative site locations in Prince George's County, located within 5 miles of the existing facility, as well as a third option of rebuilding the facilities at the existing site. The three Build Alternative locations under consideration are described below. See Figures 1 and 2 for location and study area maps of the three sites and Figure 3 for the USGS Quadrangle Maps.

Alternative A

Alternative A is approximately up to 36 acres in size, located northwest of the Joint Base Andrews Naval Air Facility and southwest of the intersection of Suitland Parkway and the Capital Beltway (I-95/I-495). It is currently an undeveloped site, heavily wooded and abuts a multi-family residential site (Upper Marlboro Quadrangle).

Alternative B

Alternative B is approximately up to 69 acres in size, located northeast of the intersection of Suitland Parkway and the Capital Beltway (I-95/I-495). The site was originally used as a Pepco Production and Training Facility, and consists of a 100,000 square-foot shop and warehouse space; a 50,000 square-foot two-story office space; a two-lane access road and 295 parking spaces (Upper Marlboro Quadrangle).

Alternative C

Alternative C would rebuild the existing facilities at Southern Avenue on up to approximately 8.5 acres. During construction, the existing facility would be closed and all functions would be relocated to the planned D.C. Village garage (Anacostia Quadrangle).

Through a query of the Chesapeake Bay Field Office of the U.S. Fish and Wildlife Service website, the federally listed threatened species, sensitive Joint-vetch (*Aeschynomene virginica*) is listed for Prince George's County, Maryland. No other federal threatened or endangered species were noted to be listed for Prince George's County, Maryland. Also noted during the query, the Upper Marlboro quadrangle has been cleared for not having any federally listed species. However, the Anacostia Quadrangle was not identified as having been "cleared".

Habitat requirements for the sensitive Joint-vetch includes the intertidal zones of fresh to brackish tidal river segments that experience twice daily flooding, typically in areas where sediments accumulate and extensive marshes are formed. These habitats occur only along stretches of river close enough to the coast to be influenced by tides, yet far enough upstream where the water is fresh to slightly brackish.

Letter to U.S. Fish and Wildlife Service, Region 5

Re: WMATA Project Review Request, Southern Avenue Bus Garage Replacement

Environmental Assessment

Page 3

No such habitat is located on or in the vicinity of the listed Alternative C, which is located on the existing site of the current Southern Avenue Bus Garage. This site is entirely developed, with no natural water features on or adjacent to the site.

As such, it is FTA's opinion that the required habitat for the sensitive Joint-vetch does not have the potential to be affected by the proposed project.

FTA is requesting U.S. Fish and Wildlife Service concurrence, under Section 7 of the Endangered Species Act, that the project is not likely to adversely affect federally listed threatened or endangered species.

If you have any further questions, please contact Ms. Melissa Barlow by telephone at (202) 219-3565 or by email at melissa.barlow@dot.gov.

Sincerely,

Letitia A. Thompson Regional Administrator

Enclosures:

Figure 1: Location Map

Figure 2: Study Area Maps

Figure 3: USGS Quadrangles (Upper Marlboro and Anacostia)

COPIES TRANSMITTED ELECTRONICALLY

while Destra

cc: Melissa Barlow, FTA-DC Metro Office

Katie Grasty, FTA Office of Planning and Environment Jim Ashe, Washington Metropolitan Area Transit Authority

Figure 1

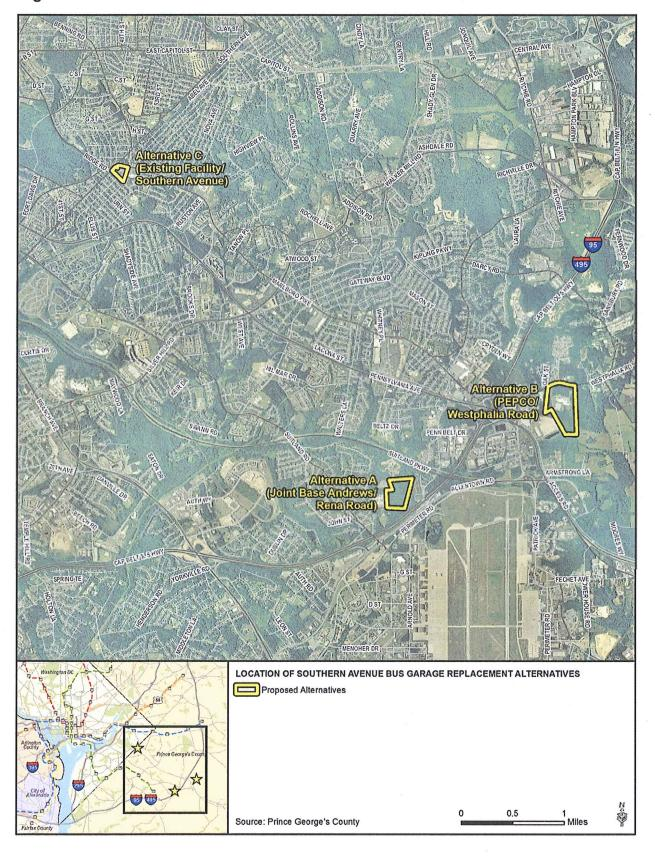


Figure 2

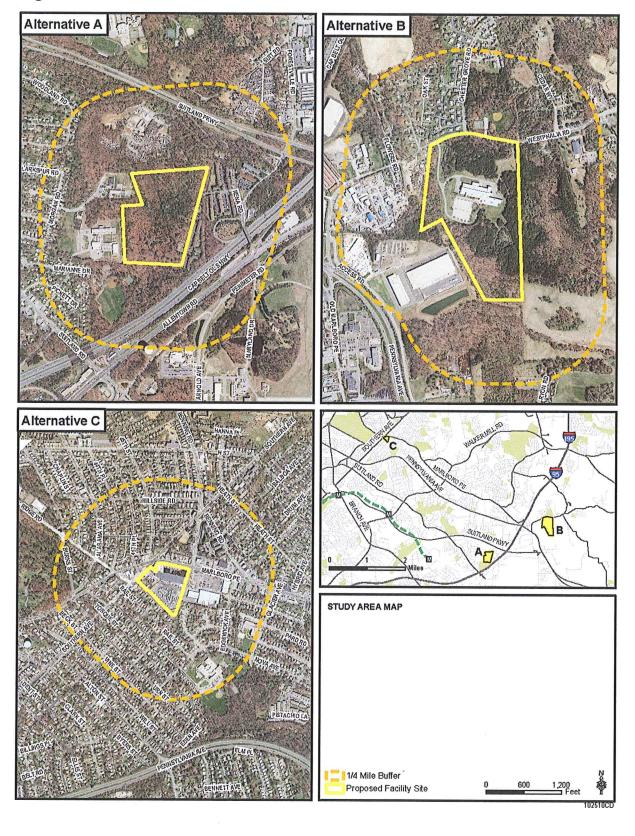


Figure 3

